THE CORPORATION OF THE MUNICIPALITY OF MISSISSIPPI MILLS

HERITAGE COMMITTEE AGENDA

Wednesday, September 25, 2019 @ 5:00 p.m.

Municipal Office, 3131 Old Perth Road, Almonte

A. APPROVAL OF AGENDA

B. DISCLOSURE OF PECUNIARY INTEREST

C. APPROVAL OF MINUTES August 16, 2019

Pages 1 - 2

D. DELEGATIONS/PRESENTATIONS

1. 5 Bridge Street – to discuss future exterior renovations

E. NEW BUSINESS

- 1. Report compiled by Sarah Moore Keepsakes Building Pages 3 23
- 2. Proposed Provincial Policy Statement 2019 Pages 24 97

F. INFO/CORRESPONDENCE

G. BUSINESS ARISING FROM MINUTES

1.	Council Resolution – 77 Little Bridge Street	Page 98
2.	Council Resolution – R. Tait McKenzie plaque	Page 99

H. ANNOUNCEMENTS

Next meeting: Wednesday, October 23, 2019 @ 5:00 p.m.

I. ADJOURNMENT

THE CORPORATION OF THE MUNICIPALITY OF MISSISSIPPI MILLS HERITAGE COMMITTEE MINUTES

Friday, August 16, 2019 @ 2:00 P.M. Ramsay Room, Municipal Office

- PRESENT: Michael Rikley-Lancaster, Chair David Thomson Stephen Brathwaite Councillor Jan Maydan Sarah More
- ABSENT: Judith Marsh, with regrets Sandra Moore, with regrets Janet Carlile, with regrets

STAFF: Roxanne Sweeney, Recording Secretary

The meeting was called to order at 200 p.m.

A. APPROVAL OF AGENDA Moved by Stephen Brathwaite Seconded by David Thomson THAT the Agenda dated August 16, 2019 be accepted as presented.

CARRIED

- B. DISCLOSURE OF PECUNIARY INTEREST None were declared.
- C. APPROVAL OF MINUTES Moved by Stephen Brathwaite Seconded by David Thomson THAT the Minutes dated June 25, 2019 be accepted as presented.

CARRIED

D. DELEGATIONS/PRESENTATIONS

 Paul and Catherine Cadieux discussed the replacement of upper windows at 77 Little Bridge Street.
 Moved by Stephen Brathwaite
 Seconded by David Thomson
 Recommendation to Council to approve the installation of vinyl arch windows at 77 Little Bridge Street as presented to the Heritage Committee.
 CARRIED

- E. NEW BUSINESS
 - R. Tait McKenzie sculpture at Almonte Old Town Hall Moved by Councillor Jan Maydan Seconded by David Thomson Recommendation to Council that the R. Tait McKenzie sculpture be mounted on the Old Town Hall at the base of the tower, on the façade of the building closet to the cenotaph.

CARRIED

2. Replacement of fence railing at 53 Main Street West Received for information.

F. INFO/CORRESPONDENCE

G. BUSINESS ARISING FROM MINUTES

H. ANNOUNCEMENT Next meeting: Date to be determined.

I. ADJOURNMENT Moved by Stephen Brathwaite THAT there being no further business before the Committee, the meeting adjourned at 2:15 p.m.

CARRIED

Roxanne Sweeney, Recording Secretary

KEEPSAKES, 102 Mill Street, Almonte

Compiled by Sarah More for the Mississippi Mills Heritage Committee, August 2019

Special thanks to Brian Gallagher & Sandra Davey

Present Owner: 2570155 Ontario Inc. 4 Gleeson Way Ottawa, ON K2J 5A2 Purchased: May 11, 2017

Present Occupant: Cashmere & Rose Flower Shop

Present Use: Floral & Gift Shop

Statement of Significance:

This two-and-a-half-storey stone building is one of the oldest commercial buildings in Almonte. It is one of the few remaining examples of commercial stone architecture in the town. The building has been used continuously as a retail establishment since construction. It was established in conjunction with the development of Almonte's first major industrial base, the woollen mills. It has served the town of Almonte throughout its' growth and has, therefore, been involved significantly in the daily life of the town.

Part 1: Historical Information

A Physical History

1. Original and Subsequent Owners:

The property itself was owned by a number of people before George Wilson bought it in 1861 for \$700.00. He had a store and residence built about 1868 by William Scrimgeour. Wilson sold this to Robert Brown and Peter McArthur in 1870 for \$8000.00. They operated a general goods store; Brown residing in Montreal. In 1881, James Robertson bought the building for \$10,000. Upon his death in 1908, the store was willed to his son, Fred, who continued as a merchant until 1928. At this point, William Pimlett bought the store and operated until 1960. In 1960, he sold the store to R.J. France for \$33,000. He sold to Arthur Baker in 1972 for \$55,000. In 1984, Arthur P. Baker sold to 592178 Ontario Inc.. In 1987, 592178 Ontario Inc. sold to Brian Gallagher. In 1998, Brian Gallagher mortgaged to Irene Kennedy. In 2012, MJ Assets purchased it. In 2017, 2570155 Ontario Inc. purchased it following an asking price of \$975,000. (1)

2. Date of Erection:

Between 1863-1870, possibly 1868 according to secondary sources,(2) although records show that Daniel Shipman carried out certain negotiations regarding the existing site in 1856.(3)

3. Architect: William Scrimgeour (1816-1899)

February 17, 1899, Almonte Gazette, page 8:

Deceased came to Carleton Place about forty years ago, and was contractor for the building of the railway bridge there. Two years later he came to Almonte, and lived here twenty years or more. He built many of the buildings that are to the fore yet, among others St. John's church, Mr. James Robertson's store, St. Paul's rectory, the Rosebank woolen mill, Young's hotel at Sand Point, and many others...(4)

4. Alterations and Additions:

Prior to 1986, the last renovation was more than 80 years earlier due to a serious fire.

The sagging back porch was an addition because the two-storey portion of the building at the rear was also an addition. Prior to the addition of the two-storey rear portion, a door was available for carriages presumably bringing produce to the grocery store.

In 1986, dormers were added when Gallagher & Davey redid the roof.

In 2004, new lintels and sills were added.

The present Keepsakes store was once divided into two storefronts so it had the numbers 100 and 102 Mill Street. The present Tea & Cake tea room at 98 Mill Street, which was once an alleyway, gives it three addresses.(5)

5. Historical Events and Persons connected with the Structure:

An article titled, *North American Life Assurance Company*, which appeared in *The Saturday Globe (later the Globe and Mail, Toronto)*, September 24, 1892 stated, "...JAMES ROBERTSON. This gentleman owns the large stone store on the corner of Mill and Bridge Streets, and it is one of the best business sites in town. The business carried on by Mr. Robertson is a general one, and the amount of produce handled by him places him among the leading produce dealers in Eastern Ontario. In his retail trade, he makes a specialty of fine dry goods and carries a large and well-selected stock, imported from Scotland, France, Germany, England. Mr. Robertson has been doing business here so long and is so well known now that his extensive business connection is his best advertise-ment."(6)

Part II: Architectural Information:

A. General Statement

1. Architectural Character:

- This is a good commercial example of a Classical Revival *(or High Victorian Gothic/ Italianate Style?)* building. The building is done in the so-called "Almonte" style, its dark grey stone quoins contrasting with the lighter grey stone of the walls. One should note the distinctive design of the lintel, which ascends above earlier, more prevalent, plain rectangular ones
- 2. Condition: Good

B. Description of Exterior

1. Overall Dimensions:

The front section of the building is three stories original, three bays wide, 5 bays long.

Two stories 3 bays long.(7)

2. Foundation:

The foundation is of local stone from the quarry of the late Clarence Williams of Carp, Ontario.

3. Wall Construction, Finish and Colour:

The 29-inch thick walls are made of light grey rubble limestone finished with darker ashlar stone corners (quoins).^(3,5)

4. Structural System and Framing:

The walls are of the masonry load-bearing type.

5. Porches:

There is a porch located on the second story at the rear.

6. Chimney:

There are two chimneys of stone, located at the north and south side of the structure. These were repointed and capped under Gallagher & Davey.

The roof structure is of sheet steel finished at each end with heavy stone corbelling terminating with a single stone chimney at each apex.⁽³⁾

7. Openings

The total absence of opening on the Bridge Street facade, and the presence of several on the Mill Street side, makes the latter the unmistakable front. Windows and doors proportionally large glass area here draw the spectator in at visually and also physically; the base stone wall (east facade) is reminiscent of a fortress barrier - stone plinths accentuate its length. The shaping of display windows enhance direct movement from the sidewalk into the shop. This treatment also provides a greater visual message of welcome as the door is made visible to other parts of the street.

A) Doors and doorways: There is a sortie door in the gable facade. It is of plain wood with a window and is probably of modern origin. There is also a plain panel door located on the northeast side. At the rear is a large double wooden door which may once have been used for carriages.

B) Windows: The windows in the three storey section are rectangular, 4 pane, double hung, with stone voussars.

The window openings remain unchanged, however, the original windows were wood double sash with exterior hinged louver shutters.⁽³⁾

8. Roof

Shape, covering: The three storey section has a high gabled roof. The roof is flat on the two storey portion. Both roof sections are sheathed in metal.

The roof structure is of sheet steel finished at each end with heavy stone corbelling terminating with a single stone chimney at each apex.⁽³⁾

C. Description of Interior:

Brian Gallagher: There was a serious fire there late in the 1800's or early 1900's and many of the beams in the basement show burn marks.

In 1986, there were ten apartments.(8)

In 2005, the exterior apartments included a kitchen, den/dining area, main bath, and living room, plus stairs, that all contain the same limestone walls as the exterior. (see images)

In 2017, the building comprised of two ground floor retail bays and seven apartment units. Six of which are one bedroom. One is two bedrooms.⁽⁷⁾

D. Site:

- A) General Setting and Orientation: The building is situated at the corner of Mill and Bridge Streets, facing north. It is intrinsically involved with the scale and rhythm of Mill Street.
- B) Outbuildings: none

Sources of Information:

- 1. North Lanark Registry Office, Almonte, Ontario
- 2. Almonte Faces and Places 1880-1980, Corporation of the Town of Almonte, c1980.
- 3. Almonte Gazette, August 29, 1984, page 11:

https://mvtm.ca/gazette2017/display-pdf?ref=1984-08-29-11

4. Almonte Gazette, February 17, 1899, page 8:

https://mvtm.ca/gazette2017/display-pdf?ref=1899-02-17-08

- 5. Undated article by Lois Tuffin found in heritage file courtesy of Roxanne Sweeney. (see images)
- 6. *The Saturday Globe*, (Toronto), September 24, 1892, Mr. J. Townsend, Photographer, pp. 1-4. (see images)
- 7. Advertisement by Dave McGahan, of CLV Realty, February 2017:

http://www.clvrealty.com/wp-content/uploads/2017/02/98-102-Mill-Street-Almonte.pdf

8. April 2, 1986, Almonte Gazette, page 3 (see images)

Images

September 24, 1892, *The Saturday Globe* (Toronto), page 3 Courtesy of Librarian Marla Weiner, Ottawa Public Library

North American Life Assurance Company: D. SHAW JAMES ROBERTSON THE ... The Globe (1844-1936); Sep 24, 1892; ProQuest Historical Newspapers: The Globe and Mail pg. 3

North American Life Assurance Company.

The thoughtful student of reform and grees will have noticed the great i ide made in the accumulation of with, especially by the middle classes, ring the past decade. The eridences this are to be found in the fact that day there are more people living on eir own properties than ever before, at they are able to procure and en-

which at the close of 1891 aggregated \$261,645,627: but perhaps a betteridea of the magnitude of the transactions which the life companies carry on with their policy-holders can be had when we mention that the accumulations held for payment of policies as they become claims amounted to \$43,002,674, each of the 100,000 policy-holders being con tributors in larger or smaller proper-



JAMES ROBERTSON.

the gentleman owns large This stone Mill store en nd Bridge of the corner and it Mill and Bridge streets, and it is one of the best business sites in the town. The business carried on by Mr. Robertson is a general one, and the amount of produce handled by him places bun among the leading produce dealers in Eastern Ontario. In his retail trade he makes a specialty of fine dry gools, and carries a large and well selected stock, imported direct from the manufac-turers in Scotland. England. France and Germany. Mr. Robertson has been do-ing business here so long and is so well and streets, ing business here so long and is so well known now that his extensive business connection is his best advertisement.

Donnie Edmonds hangs on as he gives his brother Joey a hand.

Acrobatics on the scaffolding

By Joe McNeill, Gazette staff

Armed with a hammer and chisel, local stone mason Joe Edmonds and his crew have been attacking one of the more historic and prominent structures in Almonte, the former Baker's Jewellery store building, in attempts to restore it.

With acrobatic skill, the men are giving this 118-year-old downtown building a new lease on life.

And the original quarry that supplied the stone for the structure when it was first built is once again being tapped for the renovations.

The building, on the corner of Mill and Bridge streets, is owned by Brian Gallagher and Sandra Davey who bought the place in hopes of restoring it to its original form.

Now designated as a Heritage building, it was built in 1868 by a Mr Brown and Mr MacArthur (first names unknown) who used it as a dry goods store.

The light gray limestone and darker gray quoins were cut from a quarry now owned by Clarence Williams on RR 2, Carp.

"We thought we'd have to go to Utah (United States) to get the original stone," said Mr Gallagher. "But I was talking to Des Vaughan who said the stone came from around here. I guess we lucked out."

Joe Edmonds, a local mason, is responsible for the stone work being done now to the exterior.

He said it took two men two days to cut out enough rock from the quarry to make four corner stones.

It took Mr Edmonds another week to shape those four stones in order that they match with the existing rocks in place.

Mr Edmonds said only three more

stones need to be replaced, and so they are concentrating on taking the mortar between the stones on the front of the building and replacing it with new cement.

They must also take the cap stones (those at the top of the structure) off and put brass pins in to keep the stones from falling.

"Once the weather gets warmer we shouldn't be there for more than 10 days," said Mr Edmonds.

But the work doesn't stop there.

Mr Gallagher said the entire outside renovations, including the building of a new roof and the restoration of the store front to its original form, should take five years.

Another three years will be required, according to Mr Gallagher's plans, to complete the inside changes.

"We bought the building in August of last year knowing a lot of work had to be done," said Mr Gallagher.

"It's surprising how much work is needed because the last major repairs done to the exterior were over 80 years ago."

A Heritage grant is helping to pay for some of the cost of the exterior, but any interior work is being paid for by Sandra Davey and Brian Gallagher.

There are 10 apartments in the structure the two owners hope to revamp.

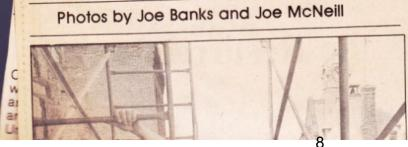
"We have lots of ideas," said Mr Gallagher, "but money is holding us back.

"We have the store to run at the same time so we must be careful."

Mrs Davey said she enjoys doing the work "most of the time."

"We like antiques and I guess this is the biggest one you can get."

is the orggest one yes that b







The scaffolding not only provided work from but a bird's eye view of



Keepsakes expands into former bakeshop next door

By Lois Tuffin Assistant editor

If customers noticed any dust in the Keepsakes gift shop last week, they can blame the construction crew next door.

Joe Edmonds and Rae Fortington cut a doorway between the gift shop and the former bakery so Keepsakes can expand this fall.

"It will give us more breathing space," Keepsakes co-owner Suzanne Charlebois said. The addition will add 72 square metres to the 180 square metres she already has.

Charlebois plans to open the new section in September as a Christmas store and eventually as a tea room for up to 10 people. She also plans to add Crabtree and Evelyn products, linens and some overflow from the store's other half.


"I hope it will create enough interest so people will shop in town that much more," Charlebois said. "I hope it will also bring more people in and create some traffic."

Charlebois took over the store Sept. 1, 1995.

The Robertson family built this stone landmark at the corner of Mill and Bridge Streets in the 1860s, said current co-owner Brian Gallagher. Since then, businesses have sold groceries, dry goods, flowers and jewelry off its shelves.

The adjacent storefront has served as a garage, pet shop, beauty salon and a roof-top greenhouse, he added. It opened as a bakery in 1985 and went through five owners before closing in February.

ing in February. The present Keepsakes store was once divided into two storefronts so it has the numbers 100 and 102 Mill Street, he said. Now adding the former bakery (98 Mill St.) gives it three addresses. Edmonds and Fortington cut the new archway through 74 centimetres of stone. Now workers have to level the floors and finish





Workers had put a large dent in the 29-inch thick wall by last Thursday afternoon. This will eventually be a stone archway in the gift shop. Photo by Lois Tuffin

the walls to prepare the new part of the store for its next tenant.

The planned tea room will require a galley kitchen and a washroom.


The back part of the old bakery will eventually become part of the back apartment, Gallagher said.





Between 1972-1984, courtesy of Brian Gallagher & Sandra Davey 11

1977?, Courtesy of Brian Gallagher & Sandra Davey










ang is salahas salasis di pinag

1.

















Courtesy of Brian Gallagher & Sandra Davey







THE CORPORATION OF THE MUNICIPALITY OF MISSISSIPPI MILLS

STAFF REPORT

DATE: September 17, 2019

TO: Committee of the Whole

FROM: Niki Dwyer, Director of Planning

SUBJECT: Proposed Provincial Policy Statement 2019

RECOMMENDATION:

THAT Council receive the Proposed Provincial Policy Statement 2019 report for information.

BACKGROUND:

Resulting from feedback received from the Most Homes, More Choice Action Plan released in May, 2019; the Province of Ontario launch a public consultation session on new proposed changes to the Provincial Policy Statement (PPS) on July 22, 2019.

The PPS is the primary provincial land use policy document that sets out minimum requirements that apply across Ontario. All land use planning decisions by local approval authorities (ie. Mississippi Mills) "shall be consistent with" the PPS.

The PPS policies are intended to protect the public interest¹ and provide policy direction related to growth and development, the use and management of resources and the protection of the environment and public health and safety.

The current draft of the PPS was adopted by the former Liberal government in 2014.

DISCUSSION:

The PPS is proposed to see 5 key areas of change which have been summarized in Schedule A.

The Ministry of Municipal Affairs and Housing has indicated that the primary focus of the review of the PPS has been central to the issue of creating more housing, bringing a focus to climate change adaptation and reducing red tape.

¹ As defined by the Planning Act.

Key questions that should be considered in reviewing the draft PPS include the following:

- 1) Do the proposed policies effectively support goals related to increasing housing supply, creating and maintaining jobs, and red tape reduction while continuing to protect the environment, farmland, and public health and safety?
- 2) Do the proposed policies strike the right balance? Why or why not?
- 3) How do these policies take into consideration the views of Ontario communities?
- 4) Are there any other policy changes that are needed to support key priorities for housing, job creation, and streamlining of development approvals?
- 5) Are there other tools that are needed to help implement the proposed policies?

In general staff note that the proposed policy results in several substantial changes that Council should be aware of:

- There is a stark dichotomy between the provision of affordable housing and policies which mandate that new development will be based on a market-based need² approach;
- Policies have been proposed to permit flexibility to permit sewage and water services in rural settlement areas (this is not the same as *rural*) but there is no clarity regarding what "certain tests" have to be met to be permitted;
- Agricultural policies are proposed to permit the erection of ground-mount solar on specialty crop areas and agricultural lands;
- There are <u>no</u> proposed changes to Natural Heritage Systems policies;
- Municipalities may adopt a voluntary management approach to locally and regionally significant wetlands (which is consistent with the existing policies we have);
- Municipalities may undertake a voluntary approach to agricultural systems approaches to enhance agricultural protection (but note: this is a change to policy only, no changes are proposed to the previous mapping approaching)
- There are several noted changes in language of the PPS to change shall to should (or vice versa) which result in major interpretation changes;
- Policies are include to permit mineral aggregate operations to permit extraction in areas of natural heritage systems where no negative impacts (there is no clarity around how this would be possible);
- A significant number of policies are proposed to have "companion policies" by the Province, but there is no information about when these would be available or what they would specify;

² Note: "Market-based need" is not defined by the PPS.

 Policies are intended to recognize and promote engagement between municipalities and Indigenous communities on land use planning and issues identification;

PUBLIC CONSULTATION:

The Province is hosting public consultation on the PPS for 90 days, expiring on October 21, 2019. Any member of the public is welcome to submit comments in one of the following ways:

 <u>Email comments directly to</u>: <u>planningconsultation@ontario.ca</u>
 <u>Submit comments through the ERO</u>: www.ero.ontario.ca/notice/091-0279
 <u>By mail</u>: Planning Consultation Provincial Planning Policy Branch 777 Bay Street 13th floor Toronto, ON M5G 2E5

SUMMARY:

The purpose of this report is for information purposes and to formally update Council on the nature and scope of changes of the proposed PPS. Council is encouraged to review the material and provide commentary on the proposed changes.

Respectfully submitted by,

Reviewed by:

Miki Dwyer, MCIP, RPP Director of Planning

Ken Kelly Chief Administrative Officer

Appendix A – Proposed Changes to PPS (Provided by MMAH) Appendix B – Track change copy of PPS (Provided by Osler Law)

Appendix A – Proposed Changes to the PPS (Provided by MMAH)



PROVINCIAL POLICY STATEMENT (PPS) REVIEW

Increasing Housing Supply & Mix

B Protecting the Environment & Public Safe

A stable housing market with sufficient supply will help make housing more attainable and affordable for the people of Ontario. It will also attract new investment and create investment-ready communities that are attractive to employers and provide workers with places to live

The PPS draft policies would:

- Increase land supply requirements that municipalities must meet:
 - Increase planning horizon from 20 to 25 years (1 1.2)
 - Increase housing land supply from 10 to 12 years (1.4 s(a))
 - Allow higher minimum requirement for serviced residential land (5 years) for upper- and single-tier municipalities (1.4.1)
- Update provincial guidance to support land budgeting (i.e. Projection Methodology) (1.1.2, 1.2.4(n))
- Increase flexibility for municipalities related to the phasing of development (1:13.7) and compact form (1:13.6)
- Add flexibility to the process for settlement area boundary expansions (e.g. allow minor adjustments subject to specific tests, highlight that study requirements should be proportionate to the size/scale of development) (1.1.3.8.1.1.3.9;
- Support the development of housing to meet current and future housing needs, and add reference to housing options and market-based needs (vision, 1.4.1, 1.4.3, Definitors: "Housing options")
- Require transit-supportive development and prioritize intensification, including potential air rights development, in proximity to transit, including corridors and stations (1.4.3(e))
- Support municipalities in achieving affordable housing targets by requiring alignment with Housing and Homelessness Plans (1 4 3(a))
- Broaden PPS policies to enhance support for development of long-term care homes (14.3(b)(!). Definions: "Special needs" & "Public service facilities")

The Made-in-Ontario Environment Plan includes a commitment to review land use policies that are critical to managing the impacts of a changing climate. Planning for extreme weather events helps protect people and property and makes financial sense

The PPS draft policies would

- Enhance direction to prepare for impacts of a changing climate (Vision, 1.1.1(), 1.1.3.2(d), 1.6.1.16.6.1(b)(2), 1.8.6.7(c), 1.8.1.2.2.1(c), 3.1.3, Definitions: "Impacts of a changing climate",)
- Enhance stormwater management policies to protect water and support climate resiliency (1667(a), 1667(c), 1667(d))
- Promote the on-site local reuse of excess soil (3.2.3)
- Maintain current policies related to natural and human made hazards which directs development away from hazardous areas including flood-prone areas in order to protect public health and safety, while work by the Special Advisor on flooding is underway (3.1)
- Maintain current policies that require municipalities in southern Ontario to identify natural heritage systems, and provide flexibility as to how to achieve this outcome (2.1.3)
- Provide a new, voluntary management approach for managing local or regionally-significant wetlands (2.1.10)
- Maintain protections for the Greenbelt

Е

Reducing Barriers & Cost

A streamlined land use planning and development process which protects what is important – while reducing barriers and costs – supports economic growth and investment and the continued prosperity of Ontarians

The PPS draft policies would:

С

- Require municipalities to take action to fast-track development applications for certain proposals (e.g. housing) (47)
- Allow mineral aggregate operations to use rehabilitation plans to demonstrate that extraction will have no negative impacts (2.5.2.2)
- Align policies and definition of cultural heritage with recent changes to the Ontario Heritage Act (Definitions "Cultural heritage landscape", various other definitions)
- Refocus PPS energy policies to support a broad range of energy types and opportunities for increased energy supply (16.11.1)
- Ground mounted solar would be permitted in prime agricultural and specialty crop areas as an on-farm diversified use (Definitors: "On-farm diversified uses")
- Make minor changes to streamline development approvals and support burden reduction

D

Supporting Rural, Northern & Indigenous Communities

Rural, northern and Indigenous communities are vital to Ontario's continued prosperity and overall well-being

he PPS draft policies would:

- Allow flexibility for communities by clarifying perceived barriers to sewage and water servicing policies for lot creation and development in rural settlement areas (1.5.6)
- Enhance municipal engagement with Indigenous communities on land use planning to help inform decision-making, build relationships and address issues upfront in the approvals process (1.2.2, 2.6.5, Vision)

Promote an agricultural systems approach to enhance agricultural protections to support critical food production and the agricultural sector as a significant economic driver (1.7.1), 2.3.2, 2.3.6.2, Definitions "Agricultural system", "Agri-food retwork")

Supporting Certainty & Economic Growth

Economic opportunities and continued investment are vital to supporting jobs and the continued economic well-being of all Ontarians. Supporting jobs is a key priority of Ontario's Open for Business agenda

The PPS draft policies would:

- Encourage municipalities to facilitate conditions for economic investment (1.3.1(c))
- At the time of official plan review or update, encourage municipalities to assess locally-identified employment areas to ensure designations are appropriate (1322)
- Provide municipalities with greater control over employment area conversions to support the forms of development and job creation that suit the local context (current and future) (1.32.5)
- Provide enhanced direction for land use compatibility and stronger protection for major facilities such as manufacturing and industrial uses where non-employment uses are planned nearby (i.e. buffering uses from new sensitive uses) (1261, 1262, 1323, pafritons: "Major facilities")

Part I: Preamble

The Provincial Policy Statement provides policy direction on matters of provincial interest related to land use planning and development. As a key part of Ontario's policy- led planning system, the Provincial Policy Statement sets the policy foundation for regulating the development and use of land. It also supports the provincial goal to enhance the quality of life for all Ontarians.

The Provincial Policy Statement provides for appropriate development while protecting resources of provincial interest, public health and safety, and the quality of the natural and built environment. The Provincial Policy Statement supports improved land use planning and management, which contributes to a more effective and efficient land use planning system.

The policies of the Provincial Policy Statement may be complemented by provincial plans or by locally-generated policies regarding matters of municipal interest. Provincial plans and municipal official plans provide a framework for comprehensive, integrated, place-based and long-term planning that supports and integrates the principles of strong communities, a clean and healthy environment and economic growth, for the long term.

<u>Municipal official plans are the most important vehicle for implementation of this</u> <u>Provincial Policy Statement and for achieving comprehensive, integrated and long-term</u> <u>planning. Official plans shall identify provincial interests and set out appropriate land</u> <u>use designations and policies.</u>

Official plans should also coordinate cross-boundary matters to complement the actions of other planning authorities and promote mutually beneficial solutions. Official plans shall provide clear, reasonable and attainable policies to protect provincial interests and direct development to suitable areas. In order to protect provincial interests, planning authorities shall keep their official plans up-to-date with this Provincial Policy Statement.

Zoning and development permit by-laws are also important for implementation of this <u>Provincial Policy Statement. Planning authorities shall keep their zoning and</u> <u>development permit by-laws up-to-date with their official plans and this Provincial</u> <u>Policy Statement.</u>

This is an unofficial comparison of changes proposed to the *Provincial Policy Statement* prepared <u>by Osler</u> <u>Hoskin Harcourt LLP</u>. Comments on the proposed changes <u>can be made prior to October 20, 2019</u>. Land use planning is only one of the tools for implementing provincial interests. A wide range of legislation, regulations, policies and programs may <u>also</u>apply to decisions with respect to *Planning Act* applications and affect planning matters, and assist in implementing these interests.

In some cases, a *Planning Act* proposal may also require approval under other legislation or regulation, and policies and plans issued under other legislation may also apply. In addition to land use approvals under the *Planning Act*, infrastructure may also require approval under other legislation and regulations. An environmental assessment process may be applied to new infrastructure and modifications to existing infrastructure under applicable legislation.

There may be circumstances where land use approvals under the *Planning Act* may be integrated with approvals under other legislation, for example, integrating the planning processes and approvals under the *Environmental Assessment Act* and the *Planning Act*, provided the intent and requirements of both Acts are met.

Within the Great Lakes – St. Lawrence River Basin, there may be circumstances where planning authorities should consider agreements related to the protection or restoration of the Great Lakes – St. Lawrence River Basin. Examples of these agreements include Great Lakes agreements between Ontario and Canada, between Ontario and Quebec and the Great Lakes States of the United States of America, and between Canada and the United States of America.

Part II: Legislative Authority

The Provincial Policy Statement is issued under the authority of section 3 of the *Planning Act* and came into effect on $\frac{\text{April 30, 2014}}{\text{20ATE}}$.

In respect of the exercise of any authority that affects a planning matter, section 3 of the *Planning Act* requires that decisions affecting planning matters "shall be consistent with" policy statements issued under the Act.

Comments, submissions or advice that affect a planning matter that are provided by the council of a municipality, a local board, a planning board, a minister or ministry, board, commission or agency of the government "shall be consistent with" this Provincial Policy Statement.

This is an unofficial comparison of changes proposed to the *Provincial Policy Statement* prepared <u>by Osler</u> <u>Hoskin Harcourt LLP</u>. Comments on the proposed changes <u>can be made prior to October 20, 2019</u>.

Part III: How to Read the Provincial Policy Statement

The provincial policy-led planning system recognizes and addresses the complex interrelationships among environmental, economic and social factors in land use planning. The Provincial Policy Statement supports a comprehensive, integrated and long-term approach to planning, and recognizes linkages among policy areas.

Read the Entire Provincial Policy Statement

The Provincial Policy Statement is more than a set of individual policies. It is to be read in its entirety and the relevant policies are to be applied to each situation. When more than one policy is relevant, a decision-maker should consider all of the relevant policies to understand how they work together. The language of each policy, including the Implementation and Interpretation policies, will assist decision-makers in understanding how the policies are to be implemented.

While specific policies sometimes refer to other policies for ease of use, these crossreferences do not take away from the need to read the Provincial Policy Statement as a whole.

There is no implied priority in the order in which the policies appear.

Consider Specific Policy Language

When applying the Provincial Policy Statement it is important to consider the specific language of the policies. Each policy provides direction on how it is to be implemented, how it is situated within the broader Provincial Policy Statement, and how it relates to other policies.

Some policies set out positive directives, such as "settlement areas shall be the focus of growth and development." Other policies set out limitations and prohibitions, such as "development and site alteration shall not be permitted." Other policies use enabling or supportive language, such as "should," "promote" and "encourage."

The choice of language is intended to distinguish between the types of policies and the nature of implementation. There is some discretion when applying a policy with enabling or supportive language in contrast to a policy with a directive, limitation or prohibition.

This is an unofficial comparison of changes proposed to the *Provincial Policy Statement* prepared <u>by Osler</u> <u>Hoskin Harcourt LLP</u>. Comments on the proposed changes <u>can be made prior to October 20, 2019</u>.

Geographic Scale of Policies

The Provincial Policy Statement recognizes the diversity of Ontario and that local context is important. Policies are outcome-oriented, and some policies provide flexibility in their implementation provided that provincial interests are upheld.

While the Provincial Policy Statement is to be read as a whole, not all policies will be applicable to every site, feature or area. The Provincial Policy Statement applies at a range of geographic scales.

Some of the policies refer to specific areas or features and can only be applied where these features or areas exist. Other policies refer to planning objectives that need to be considered in the context of the municipality or planning area as a whole, and are not necessarily applicable to a specific site or development proposal.

Policies Represent Minimum Standards

The policies of the Provincial Policy Statement represent minimum standards.

Within the framework of the provincial policy-led planning system, planning authorities and decision-makers may go beyond these minimum standards to address matters of importance to a specific community, unless doing so would conflict with any policy of the Provincial Policy Statement.

Defined Terms and Meanings

Except for references to legislation which are italicized, other italicized terms in the Provincial Policy Statement are defined in the Definitions section. For non-italicized terms, the normal meaning of the word applies. Terms may be italicized only in specific policies; for these terms, the defined meaning applies where they are italicized and the normal meaning applies where they are not italicized. Defined terms in the Definitions section are intended to capture both singular and plural forms of these terms in the policies.

Guidance Material

Guidance material and technical criteria may be issued from time to time to assist planning authorities and decision-makers with implementing the policies of the Provincial Policy Statement. Information, technical criteria and approaches outlined in guidance material are meant to support but not add to or detract from the policies of the Provincial Policy Statement.

This is an unofficial comparison of changes proposed to the *Provincial Policy Statement* prepared <u>by Osler</u> <u>Hoskin Harcourt LLP</u>. Comments on the proposed changes <u>can be made prior to October 20, 2019</u>.

Relationship with Provincial Plans

The Provincial Policy Statement provides overall policy directions on matters of provincial interest related to land use planning and development in Ontario, and applies province-wide, except where this policy statement or another provincial plan provides otherwise.

Provincial plans, such as the Greenbelt Plan, <u>theA_Place</u> to Grow: Growth Plan for the Greater Golden Horseshoe and the Growth Plan for Northern Ontario, build upon the policy foundation provided by the Provincial Policy Statement. They provide<u>additional</u> land use planning policies to address issues facing specific geographic areas in Ontario.

Provincial plans are to be read in conjunction with the Provincial Policy Statement. They take precedence over the policies of the Provincial Policy Statement to the extent of any conflict, except where the relevant legislation provides otherwise.

Where the policies of provincial plans address the same, similar, related, or overlapping matters as the policies of the Provincial Policy Statement, applying the more specific policies of the provincial plan satisfies the more general requirements of the Provincial Policy Statement. In contrast, where matters addressed in the Provincial Policy Statement do not overlap with policies in provincial plans, the policies in the Provincial Policy Statement must be independently satisfied.

Land use planning decisions made by municipalities, planning boards, the Province, or a commission or agency of the government must be consistent with the Provincial Policy Statement. Where provincial plans are in effect, planning decisions must conform or not conflict with them, as the case may be.

This is an unofficial comparison of changes proposed to the *Provincial Policy Statement* prepared <u>by Osler</u> <u>Hoskin Harcourt LLP</u>. Comments on the proposed changes <u>can be made prior to October 20, 2019</u>.

Part IV: Vision for Ontario's Land Use Planning System

The long-term prosperity and social well-being of Ontario depends upon planning for strong, sustainable and resilient communities for people of all ages, a clean and healthy environment, and a strong and competitive economy.

Ontario is a vast province with diverse urban, rural and northern communities which may face different challenges related to diversity in population, economic activity, pace of growth and physical and natural conditions. Some areas face challenges related to maintaining population and diversifying their economy, while other areas face challenges related to accommodating and managing the development and population growth which is occurring, while protecting important resources and the quality of the natural environment.

Ontario<u>The</u> Province's rich cultural diversity is one of its distinctive and defining features. The Provincial Policy Statement reflects Ontario's diversityIndigenous communities have a unique relationship with the land and its resources, which includescontinues to shape the historieshistory and cultureseconomy of Aboriginal peoples, and is based on good land use planning principles that apply in communities across <u>Ontario</u>the Province today. Ontario recognizes the unique role Indigenous communities' perspectives and traditional knowledge to land use planning decisions. The Province recognizes the importance of consulting with Aboriginal communities on planning matters that may affect their rights and interests.section 35 Aboriginal or treaty rights. Planning authorities are encouraged to build constructive, cooperative relationships through meaningful engagement with Indigenous communities to facilitate knowledge-sharing in land use planning decision-making.

The Provincial Policy Statement focuses growth and development within urban and rural settlement areas while supporting the viability of rural areas. It recognizes that the wise management of land use change may involve directing, promoting or sustaining development. Land use must be carefully managed to accommodate appropriate development to meet the full range of current and future needs, while achieving efficient development patterns and avoiding significant or sensitive resources and areas which may pose a risk to public health and safety. <u>Planning authorities are encouraged to permit and facilitate a range of housing options, including new development as well as residential intensification, to respond to current and future needs.</u>

This is an unofficial comparison of changes proposed to the *Provincial Policy Statement* prepared <u>by Osler</u> <u>Hoskin Harcourt LLP</u>. Comments on the proposed changes <u>can be made prior to October 20, 2019</u>.

Efficient development patterns optimize the use of land, resources and public investment in infrastructure and public service facilities. These land use patterns promote a mix of housing, including affordable housing, employment, recreation, parks and open spaces, and transportation choices that increase the use of active transportation and transit before other modes of travel. They also support the financial well- being of the Province and municipalities over the long term, and minimize the undesirable effects of development, including impacts on air, water and other resources. They also permit better adaptation and response to the impacts of a changing climate, which will vary from region to region. Strong, liveable and healthy communities promote and enhance human health and social well-being, are economically and environmentally sound, and are resilient to climate change.

The Province's natural heritage resources, water resources, including the Great Lakes, agricultural resources, mineral resources, and cultural heritage and archaeological resources provide important environmental, economic and social benefits. The wise use and management of these resources over the long term is a key provincial interest. The Province must ensure that its resources are managed in a sustainable way to conserve biodiversity, protect essential ecological processes and public health and safety, provide for the production of food and fibre, minimize environmental and social impacts, provide for recreational opportunities (e.g. fishing, hunting and hiking) and meet its long-term needs. It is equally important to protect the overall health and safety of the population. The Provincial Policy Statement directs development away from areas of natural and human- made hazards. This preventative approach supports provincial and municipal financial well- being over the long term, protects public health and safety, and minimizes cost, risk and social disruption.

Taking action to conserve land and resources avoids the need for costly remedial measures to correct problems and supports economic and environmental principles.

Strong communities, a clean and healthy environment and a strong economy are inextricably linked. Long-term prosperity, human and environmental health and social well- being should take precedence over short-term considerations.

The fundamental principles set out in the Provincial Policy Statement apply throughout Ontario. To support our collective well-being, now and in the future, all land use must be well managed.

This is an unofficial comparison of changes proposed to the *Provincial Policy Statement* prepared <u>by Osler</u> <u>Hoskin Harcourt LLP</u>. Comments on the proposed changes <u>can be made prior to October 20, 2019</u>.

Part V: Policies

1.0 Building Strong Healthy Communities

Ontario is a vast province with urban, rural, and northern communities with diversity in population, economic activities, pace of growth, service levels and physical and natural conditions. Ontario's long-term prosperity, environmental health and social well-being depend on wisely managing change and promoting efficient land use and development patterns. Efficient land use and development patterns support sustainability by promoting strong, liveable, healthy and resilient communities, protecting the environment and public health and safety, and facilitating economic growth.

Accordingly:

1.1 Managing and Directing Land Use to Achieve Efficient and Resilient Development and Land Use Patterns

- 1.1.1 Healthy, liveable and safe communities are sustained by:
 - a) promoting efficient development and land use patterns which sustain the financial well-being of the Province and municipalities over the long term;
 - b) accommodating an appropriate <u>market-based</u> range and mix of residential <u>types</u> (including secondsingle-detached, additional_ <u>residential</u> units, <u>multi-unit housing</u>, affordable housing and housing for older persons), employment (including industrial and commercial), institutional (including places of worship, cemeteries and long-term care homes), recreation, park and open space, and other uses to meet long-term needs;
 - c) avoiding development and land use patterns which may cause environmental or public health and safety concerns;
 - d) avoiding development and land use patterns that would prevent the efficient expansion of *settlement areas* in those areas which are adjacent or close to *settlement areas*;
 - e) promoting the integration of land use planning, growth management, *transit-supportive* development, *intensification* and *infrastructure* planning to achieve cost-effective development patterns, optimization of transit investments, and standards to minimize land consumption and servicing costs;

This is an unofficial comparison of changes proposed to the *Provincial Policy Statement* prepared <u>by Osler</u> <u>Hoskin Harcourt LLP</u>. Comments on the proposed changes <u>can be made prior to October 20, 2019</u>.

- f) improving accessibility for persons with disabilities and older persons by identifying, preventing and removingaddressing land use barriers which restrict their full participation in society;
- g) ensuring that necessary *infrastructure*, electricity generation facilities and transmission and distribution systems, and *public service facilities* are or will be available to meet current and projected needs; and
- h) promoting development and land use patterns that conserve biodiversity: and consider
- i) <u>preparing for the regional and local impacts of a changing climate.</u>
- 1.1.2 Sufficient land shall be made available to accommodate an appropriate range and mix of land uses to meet projected needs for a time horizon of up to 2025 years,_informed by provincial guidelines. However, where an alternate time period has been established for specific areas of the Province as a result of a provincial planning exercise or a *provincial plan*, that time frame may be used for municipalities within the area.

Within *settlement areas*, sufficient land shall be made available through *intensification* and *redevelopment* and, if necessary, *designated growth areas*.

Nothing in policy 1.1.2 limits the planning for *infrastructure* and *public service facilities* and *employment areas* beyond a $\frac{2025}{20}$ -year time horizon.

1.1.3 Settlement Areas

Settlement areas are urban areas and rural settlement areas, and include cities, towns, villages and hamlets. Ontario's settlement areas vary significantly in terms of size, density, population, economic activity, diversity and intensity of land uses, service levels, and types of infrastructure available.

The vitality<u>and regeneration</u> of settlement areas is critical to the long-term economic prosperity of our communities. Development pressures and land use change will vary across Ontario. It is in the interest of all communities to use land and resources wisely, to promote efficient development patterns, protect resources, promote green spaces, ensure effective use of infrastructure and public service facilities and minimize unnecessary public expenditures.

1.1.3.1 *Settlement areas* shall be the focus of growth and development, and their vitality and regeneration shall be promoted.

- 1.1.3.2 Land use patterns within *settlement areas* shall be based on:-a)_densities and a mix of land uses which:
 - a) efficiently use land and resources;
 - b) are appropriate for, and efficiently use, the *infrastructure* and *public service facilities* which are planned or available, and avoid the need for their unjustified and/or uneconomical expansion;
 - c) minimize negative impacts to air quality and climate change, and promote energy efficiency;
 - d) prepare for the *impacts of a changing climate*;
 - e) support *active transportation*;
 - f) are *transit-supportive*, where transit is planned, exists or maybe developed; and
 - g) are *freight-supportive*; and

b) Land use patterns within *settlement areas* shall also be based on a range of uses and opportunities for *intensification* and *redevelopment* in accordance with the criteria in policy 1.1.3.3, where this can be accommodated.

1.1.3.3 Planning authorities shall identify appropriate locations and promote opportunities for *transit-supportive* development, accommodating a significant supply and range of *housing options* through *intensification* and *redevelopment* where this can be accommodated taking into account existing building stock or areas, including *brownfield sites*, and the availability of suitable existing or planned *infrastructure* and *public service facilities* required to accommodate projected needs.

Intensification and *redevelopment* shall be directed in accordance with the policies of Section 2: Wise Use and Management of Resources and Section 3: Protecting Public Health and Safety.

- 1.1.3.4 Appropriate development standards should be promoted which facilitate *intensification*, *redevelopment* and compact form, while avoiding or mitigating risks to public health and safety.
- 1.1.3.5 Planning authorities shall establish and implement minimum targets for *intensification* and *redevelopment* within built-up areas, based on local conditions. However, where provincial targets are established through *provincial plans*, the provincial target shall represent the minimum target for affected areas.

This is an unofficial comparison of changes proposed to the *Provincial Policy Statement* prepared <u>by Osler</u> <u>Hoskin Harcourt LLP</u>. Comments on the proposed changes <u>can be made prior to October 20, 2019</u>.

- 1.1.3.6 New development taking place in *designated growth areas* should occur adjacent to the existing built-up area and <u>shallshould</u> have a compact form, mix of uses and densities that allow for the efficient use of land, *infrastructure* and *public service facilities*.
 - 1.1.3.7 Planning authorities <u>shallshould</u> establish and implement phasing policies to ensure:
 - a) that specified targets for *intensification* and *redevelopment* are achieved prior to, or concurrent with, new development within *designated growth areas*; and
 - b) the orderly progression of development within *designated growth areas* and the timely provision of the *infrastructure* and *public service facilities* required to meet current and projected needs.
 - 1.1.3.8 A planning authority may identify a *settlement area* or allow the expansion of a *settlement area* boundary only at the time of a *comprehensive review* and only where it has been demonstrated that:
 - a) sufficient opportunities <u>forto accommodate</u> growth<u>and to satisfy</u> <u>market demand</u> are not available through *intensification*, *redevelopment* and *designated growth areas* to accommodate the projected needs over the identified planning horizon;
 - b) the *infrastructure* and *public service facilities* which are planned or available are suitable for the development over the long term, are financially viable over their life cycle, and protect public health and safety and the natural environment;
 - c) in prime agricultural areas:
 - 1. the lands do not comprise *specialty crop areas*;
 - 2. alternative locations have been evaluated, and
 - i. there are no reasonable alternatives which avoid *prime agricultural areas*; and
 - ii. there are no reasonable alternatives on lower priority agricultural lands in *prime agricultural areas*;
 - d) the new or expanding *settlement area* is in compliance with the *minimum distance separation formulae*; and
 - e) <u>impacts</u> from new or expanding *settlement areas* on agricultural operations which are adjacent or close to the *settlement area* are<u>avoided</u>, and where avoidance is not possible, impacts are minimized and mitigated to the extent feasible<u>in accordance with provincial</u>

guidelines. In undertaking a *comprehensive review* the level of detail of the assessment should correspond with the complexity and scale of the settlement boundary expansion or development proposal

In determining the most appropriate direction for expansions to the boundaries of settlement areas or the identification of a settlement area by a planning authority, a planning authority shall apply the policies of Section 2: Wise Use and Management of Resources and Section 3: Protecting Public Health and Safety.

1.1.3.9Notwithstanding policy 1.1.3.8, municipalities may permit adjustments of
settlement area boundaries outside a comprehensive review provided:

- a) <u>there would be no net increase in land within the *settlement_areas*;</u>
- b) <u>the adjustment would support the municipality's ability to meet</u> <u>intensification and redevelopment targets established by the</u> <u>municipality;</u>
- *prime agricultural areas* are addressed in accordance with 1.1.3.8 (c),
 (d) and (e); and
- d) <u>the settlement area to which lands would be added is</u> <u>appropriately serviced and there is sufficient reserve</u> <u>infrastructure capacity to service the lands.</u>

1.1.4 Rural Areas in Municipalities

Rural areas are important to the economic success of the Province and our quality of life. Rural areas are a system of lands that may include rural settlement areas, rural lands, prime agricultural areas, natural heritage features and areas, and other resource areas. Rural areas and urban areas are interdependent in terms of markets, resources and amenities. It is important to leverage rural assets and amenities and protect the environment as a foundation for a sustainable economy.

Ontario's rural areas have diverse population levels, natural resources, geographies and physical characteristics, and economies. Across rural Ontario, local circumstances vary by region. For example, northern Ontario's natural environment and vast geography offer different opportunities than the predominately agricultural areas of southern regions of the Province.

1.1.4.1 Healthy, integrated and viable *rural areas* should be supported by:

a) building upon rural character, and leveraging rural amenities and

assets;

- b) promoting regeneration, including the redevelopment of *brownfield sites*;
- c) accommodating an appropriate range and mix of housing in rural *settlement areas*;
- d) encouraging the conservation and *redevelopment* of existing rural housing stock on *rural lands*;
- e) using rural *infrastructure* and *public service facilities* efficiently;
 - f) promoting diversification of the economic base and employment opportunities through goods and services, including value-added products and the sustainable management or use of resources;
 - g) providing opportunities for sustainable and diversified tourism, including leveraging historical, cultural, and natural assets;
 - h) conserving biodiversity and considering the ecological benefits provided by nature; and
 - i) providing opportunities for economic activities in *prime agricultural areas*, in accordance with policy 2.3.
- 1.1.4.2 In *rural areas*, rural *settlement areas* shall be the focus of growth and development and their vitality and regeneration shall be promoted.
- 1.1.4.3 When directing development in rural *settlement areas* in accordance with policy 1.1.3, planning authorities shall give consideration to rural characteristics, the scale of development and the provision of appropriate service levels.
- 1.1.4.4 Growth and development may be directed to *rural lands* in accordance with policy 1.1.5, including where a municipality does not have a *settlement area*.

1.1.5 Rural Lands in Municipalities

- 1.1.5.1 When directing development on *rural lands*, a planning authority shall apply the relevant policies of Section 1: Building Strong Healthy Communities, as well as the policies of Section 2: Wise Use and Management of Resources and Section 3: Protecting Public Health and Safety.
- 1.1.5.2 On *rural lands* located in municipalities, permitted uses are:
 - a) the management or use of resources;
 - b) resource-based recreational uses (including recreational dwellings);
 - c) limited residential development;

- d) home occupations and home industries;
- e) cemeteries; and
- f) other rural land uses.

Agricultural uses, agriculture-related uses, on-farm diversified uses and *normal farm practices* should <u>be promoted and protected in accordance with provincial</u> standards.

- 1.1.5.3 Recreational, tourism and other economic opportunities should be promoted.
- 1.1.5.4 Development that is compatible with the rural landscape and can be sustained by rural service levels should be promoted.
- 1.1.5.5 Development shall be appropriate to the *infrastructure* which is planned or available, and avoid the need for the unjustified and/or uneconomical expansion of this *infrastructure*.
- 1.1.5.6 Opportunities should be retained to locate new or expanding land uses that require separation from other uses.
- 1.1.5.7 Opportunities to support a diversified rural economy should be promoted by protecting agricultural and other resource-related uses and directing non-related development to areas where it will minimize constraints on these uses.
 - **1.1.5.8** Agricultural uses, agriculture-related uses, on-farm diversified uses and normal farm practices should be promoted and protected in accordance with provincial standards.
- 1.1.5.8 New land uses, including the creation of lots, and new or expanding livestock facilities, shall comply with the *minimum distance separation formulae*.

1.1.6 Territory Without Municipal Organization

- 1.1.6.1 On *rural lands* located in territory without municipal organization, the focus of development activity shall be related to the sustainable management or use of resources and resource-based recreational uses (including recreational dwellings).
- 1.1.6.2 Development shall be appropriate to the *infrastructure* which is planned or available, and avoid the need for the unjustified and/or uneconomical expansion of this *infrastructure*.

- 1.1.6.3 The establishment of new permanent townsites shall not be permitted.
- 1.1.6.4 In areas adjacent to and surrounding municipalities, only development that is related to the sustainable management or use of resources and resourcebased recreational uses (including recreational dwellings) shall be permitted. Other uses may only be permitted if:
 - a) the area forms part of a planning area;
 - b) the necessary *infrastructure* and *public service facilities* are planned or available to support the development and are financially viable over their life cycle; and
 - c) it has been determined, as part of a *comprehensive review*, that the impacts of development will not place an undue strain on the *public service facilities* and *infrastructure* provided by adjacent municipalities, regions and/or the Province.

1.2 Coordination

- 12.1 A coordinated, integrated and comprehensive approach should be used when dealing with planning matters within municipalities, across lower, single and/or upper-tier municipal boundaries, and with other orders of government, agencies and boards including:
 - a) managing and/or promoting growth and development<u>that is</u> integrated with *infrastructure* planning:
 - b) economic development strategies;
 - c) managing natural heritage, water, agricultural, mineral, and cultural heritage and archaeological resources;
 - d) infrastructure, electricity generation facilities and transmission and distribution systems, multimodal transportation systems, public service facilities and waste management systems;
 - e) ecosystem, shoreline, watershed, and Great Lakes related issues;
 - f) natural and human-made hazards;
 - g) population, housing and employment projections, based on *regional market areas*; and
 - h) addressing housing needs in accordance with provincial policy statements such as the Ontario Housing Policy Statement: Service Manager Housing and Homelessness Plans.

- 12.2 Planning authorities are encouraged <u>to</u>shall engage with Indigenous <u>communities and</u> coordinate <u>on land use</u> planning matters with <u>Aboriginal communities</u>.
- 12.3 Planning authorities should coordinate emergency management and other economic, environmental and social planning considerations to support efficient and resilient communities.
- 12.4 Where planning is conducted by an upper-tier municipality, the upper-tier municipality in consultation with lower-tier municipalities shall:
 - a) identify, coordinate and allocate population, housing and employment projections for lower-tier municipalities. Allocations and projections by upper- tier municipalities shall be based on and reflect *provincial plans* where these exist <u>and informed by provincial guidelines</u>;
 - b) identify areas where growth or development will be directed, including the identification of nodes and the corridors linking these nodes;
 - c) identify targets for *intensification* and *redevelopment* within all or any of the lower-tier municipalities, including minimum targets that should be met before expansion of the boundaries of *settlement areas* is permitted in accordance with policy 1.1.3.8;
 - d) where <u>major</u> transit corridors exist or are to be developed, identify density targets for areas adjacent or in proximity to these corridors_ and stations, including minimum targets that should be met before expansion of the boundaries of *settlement areas* is permitted in accordance with policy 1.1.3.8; and
 - e) identify and provide policy direction for the lower-tier municipalities on matters that cross municipal boundaries.
- 12.5 Where there is no upper-tier municipality, planning authorities shall ensure that policy 1.2.4 is addressed as part of the planning process, and should coordinate these matters with adjacent planning authorities.

12.6 Land Use Compatibility

1.2.6.1 Major facilities and sensitive land uses shouldshall be planned to ensure they are appropriately designed, buffered and/or separated from each otherand developed to preventavoid, or if avoidance is not possible, minimize and mitigate any potential adverse effects from odour, noise and other contaminants, minimize risk to public health and safety, and to ensure the

long-term<u>operational</u> and <u>economic</u> viability of *major facilities<u>in accordance</u>* with provincial guidelines, standards and procedures.

- 1.2.6.2 Where avoidance is not possible in accordance with policy 1.2.6.1, planning authorities shall ensure that the planning and *development* of *sensitive land uses* adjacent to existing or planned industrial, manufacturing, or other uses that are particularly vulnerable to encroachment are only permittedif:
 - a) alternative locations for the proposed *sensitive land uses* have been evaluated and there are no reasonable alternative locations; and
 - b) potential impacts of these uses are minimized and mitigated in accordance with provincial guidelines, standards and procedures.

This is an unofficial comparison of changes proposed to the *Provincial Policy Statement* prepared <u>by Osler</u> <u>Hoskin Harcourt LLP</u>. Comments on the proposed changes <u>can be made prior to October 20, 2019</u>.

1.3 Employment

- 1.3.1 Planning authorities shall promote economic development and competitiveness by:
 - a) providing for an appropriate mix and range of employmentand, institutional, and mixed uses to meet long-term needs;
 - b) providing opportunities for a diversified economic base, including maintaining a range and choice of suitable sites for employment uses which support a wide range of economic activities and ancillary uses, and take into account the needs of existing and future businesses;
 - c) <u>facilitating the conditions for economic investment by identifying</u> <u>strategic sites for investment, monitoring the availability and</u> <u>suitability of employment sites, including market-ready sites, and</u> <u>seeking to address potential barriers to investment;</u>
 - d) encouraging compact, mixed-use development that incorporates compatible employment uses to support liveable and resilient communities, with consideration of housing policy <u>1.4; and</u>
 - e) ensuring the necessary *infrastructure* is provided to support current and projected needs.

1.3.2 Employment Areas

- 1.3.2.1 Planning authorities shall plan for, protect and preserve *employment areas* for current and future uses and ensure that the necessary *infrastructure* is provided to support current and projected needs.
- 1.3.2.2At the time of the official plan review or update, planning authorities should
assess employment areas identified in local official plans to ensure that this
designation is appropriate to the planned function of the employment area.

Employment areas planned for industrial and manufacturing uses shall provide for separation or mitigation from *sensitive land uses* to maintain the long-term operational and economic viability of the planned uses and function of these areas.

This is an unofficial comparison of changes proposed to the *Provincial Policy Statement* prepared <u>by Osler</u> <u>Hoskin Harcourt LLP</u>. Comments on the proposed changes <u>can be made prior to October 20, 2019</u>.

1.3.2.3 Within *employment areas* planned for industrial and manufacturing uses, planning authorities shall prohibit residential and institutional uses that are not ancillary to the primary employment uses in order to maintain land use compatibility.

Employment areas planned for industrial and manufacturing uses, should include an appropriate transition to adjacent non-*employment areas*.

- 1.3.2.4 Planning authorities may permit conversion of lands within *employment areas* to non-employment uses through a *comprehensive review*, only where it has been demonstrated that the land is not required for employment purposes over the long term and that there is a need for the conversion.
- 1.3.2.5 Notwithstanding policy 1.3.2.4, and until the official plan review or update in policy 1.3.2.4 is undertaken and completed, lands within existing *employment areas* may be converted to a designation that permits. non-employment uses provided the area has not been identified as provincially significant through a provincial plan exercise or as regionally-significant by a regional economic development corporation working together with affected upper- and single- tier municipalities and subject to the following:
 - <u>a)</u> there is an identified need for the conversion and the land is not required for employment purposes over the long term;
 - b) the proposed uses would not adversely affect the overall viability of the *employment area*; and
 - <u>c)</u> existing or planned *infrastructure* and *public service facilities* are available to accommodate the proposed uses.
- 1.3.2.6 Planning authorities shall protect *employment areas* in proximity to *major goods movement facilities and corridors* for employment uses that require those locations.
- 1.3.2.7 Planning authorities may plan beyond 2025 years for the long-term protection of employment areas provided lands are not designated beyond the planning horizon identified in policy 1.1.2.

This is an unofficial comparison of changes proposed to the *Provincial Policy Statement* prepared <u>by Osler</u> <u>Hoskin Harcourt LLP</u>. Comments on the proposed changes <u>can be made prior to October 20, 2019</u>.

1.4 Housing

- 1.4.1 To provide for an appropriate range and mix of *housing* types<u>options</u> and densities required to meet projected requirements of current and future residents of the *regional market area*, planning authorities shall:
 - a) maintain at all times the ability to accommodate residential growth for a minimum of <u>1012</u> years through *residential intensification* and *redevelopment* and, if necessary, lands which are *designated and available* for residential development; and
 - b) maintain at all times where new development is to occur, land with servicing capacity sufficient to provide at least a three-year supply of residential units available through lands suitably zoned to facilitate *residential intensification* and *redevelopment*, and land in draft approved and registered plans.

Upper-tier and single-tier municipalities may choose to maintain land with servicing capacity sufficient to provide at least a five-year supply of residential units available through lands suitably zoned to facilitate residential intensification and redevelopment, and land in draft approved and registered plans.

- 1.4.2 Where planning is conducted by an upper-tier municipality:
 - a) the land and unit supply maintained by the lower-tier municipality identified in policy 1.4.1 shall be based on and reflect the allocation of population and units by the upper-tier municipality; and
 - b) the allocation of population and units by the upper-tier municipality shall be based on and reflect *provincial plans* where these exist.
- 1.4.3 Planning authorities shall provide for an appropriate range and mix of housing types<u>options</u> and densities to meet projected requirements<u>market-based needs</u> of current and future residents of the regional market area by:
 - a) establishing and implementing minimum targets for the provision of housing which is *affordable* to *low and moderate income households*_and which aligns with applicable housing and homelessness plans.
 However, where planning is conducted by an upper-tier municipality, the upper-tier municipality in consultation with the lower-tier

municipalities may identify a higher target(s) which shall represent the minimum target(s) for these lower-tier municipalities;

- b) permitting and facilitating:
 - all forms of housing <u>options</u> required to meet the social, health, <u>economic</u> and well- being requirements of current and future residents, including *special needs* requirements<u>and needs</u> <u>arising from demographic changes and employment</u> <u>opportunities</u>; and
 - all formstypes of residential intensification, includingsecondadditional residential units, and redevelopment in accordance with policy 1.1.3.3;
- c) directing the development of new housing towards locations where appropriate levels of *infrastructure* and *public service facilities* are or will be available to support current and projected needs;
- d) promoting densities for new housing which efficiently use land, resources, *infrastructure* and *public service facilities*, and support the use of *active transportation* and transit in areas where it exists or is to be developed;
- e) requiring *transit-supportive* development and prioritizing *intensification*, including potential air rights development, in proximity to transit, including corridors and stations; and
- f) establishing development standards for *residential intensification*, *redevelopment* and new residential development which minimize the cost of housing and facilitate compact form, while maintaining appropriate levels of public health and safety.

1.5 Public Spaces, Recreation, Parks, Trails, and Open Space

- 1.5.1 Healthy, active communities should be promoted by:
 - a) planning public streets, spaces and facilities to be safe, meet the needs of pedestrians, foster social interaction and facilitate *active transportation* and community connectivity;
 - b) planning and providing for a full range and equitable distribution of publicly-accessible built and natural settings for *recreation*, including facilities, parklands, public spaces, open space areas, trails and linkages, and, where practical, water-based resources;
 - c) providing opportunities for public access to shorelines; and
 - d) recognizing provincial parks, conservation reserves, and other protected areas, and minimizing negative impacts on these areas.

This is an unofficial comparison of changes proposed to the *Provincial Policy Statement* prepared <u>by Osler</u> <u>Hoskin Harcourt LLP</u>. Comments on the proposed changes <u>can be made prior to October 20, 2019</u>.

1.6 Infrastructure and Public Service Facilities

1.6.1 Infrastructure, electricity generation facilities and transmission and distribution systems, and public service facilities shall be provided in a coordinated, an efficient and cost-effective manner that-considersprepares for the impacts from of a changing climate change while accommodating projected needs.

Planning for *infrastructure*, electricity generation facilities and transmission and distribution systems, and *public service facilities* shall be coordinated and integrated with land use planning<u>and growth management</u> so that they are:

- a) financially viable over their life cycle, which may be demonstrated through asset management planning; and
- b) available to meet current and projected needs.
- 1.6.2 Planning authorities should promote green *infrastructure* to complement *infrastructure*.
- 1.6.3 Before consideration is given to developing new *infrastructure* and *public service facilities*:
 - a) the use of existing *infrastructure* and *public service facilities* should be optimized; and
 - b) opportunities for adaptive re-use should be considered, wherever feasible.
- 1.6.4 *Infrastructure* and *public service facilities* should be strategically located to support the effective and efficient delivery of emergency management services.
- 1.6.5 *Public service facilities* should be co-located in community hubs, where appropriate, to promote cost-effectiveness and facilitate service integration, access to transit and *active transportation*.

1.6.6 Sewage, Water and Stormwater

1.6.6.1 Planning for *sewage and water services* shall:

a) direct and accommodate expected forecasted growth or-

development in a manner that promotes the efficient use and

optimization of existing:

1.municipal sewage services and municipal water services; and

- 2. *private communal sewage services* and *private communal water services*, where *municipal sewage services* and *municipal water services* are not available<u>or feasible</u>;
- b) ensure that these systems are provided in a manner that:
 - 1. can be sustained by the water resources upon which such services rely;
 - 2. prepares for the *impacts of a changing climate*;
 - 3. is feasible, and financially viable and complies with all regulatory requirements over their lifecycle; and
 - 4. protects human health<u>and</u> safety, and the natural environment;
- c) promote water conservation and water use efficiency;
- d) integrate servicing and land use considerations at all stages of the planning process; and
- e) be in accordance with the servicing hierarchy outlined through policies 1.6.6.2, 1.6.6.3, 1.6.6.4 and 1.6.6.5.<u>For clarity, where</u> *municipal sewage services and municipal water services* are not available, planned or feasible, planning authorities have the ability to consider the use of the servicing options set out through policies 1.6.6.3, 1.6.6.4, and 1.6.6.5 provided that the specified conditions are met.
- 1.6.6.2 Municipal sewage services and municipal water services are the preferred form of servicing for settlement <u>areas to support protection of the</u> <u>environment and minimize potential risks to human health and safety.-</u> Intensification and redevelopment Within settlement areas <u>onwith</u> existing municipal sewage services and municipal water services <u>should</u>, <u>intensification</u> and <u>redevelopment shall</u> be promoted₇ wherever feasible_to <u>optimize the use_of the services</u>.
- 1.6.6.3 Where *municipal sewage services* and *municipal water services* are notprovided_available, municipalities may allow the use of planned or feasible private communal sewage services and private communal water services are_ the preferred form of servicing for multi- unit/lot development to support protection of the environment and minimize potential risks to human health and safety.
- 1.6.6.4 Where municipal sewage services and municipal water services or private communal sewage services and private communal water services are not This is an unofficial comparison of changes proposed to the Provincial Policy Statement prepared by Osler Hoskin Harcourt LLP. Comments on the proposed changes can be made prior to October 20, 2019.

provided<u>available</u>, planned or feasible, individual on-site sewage services and individual on-site water services may be used provided that site conditions are suitable for the long-term provision of such services with no negative impacts. In settlement areas, these<u>individual on-site sewage services and</u> individual on-site water services may only be used for infilling and minor rounding out of existing development.

At the time of the official plan review or update, planning authorities should assess the long-term impacts of *individual on-site sewage services* and *individual on-site water services* on the environmental health and the character of rural *settlement areas*. Where planning is conducted by an upper-tier municipality, the upper-tier municipality should work with lowertier municipalities at the time of the official plan review or update to assess the long-term impacts of *individual on-site sewage services* and *individual onsite water services* on the environmental health and the desired character of rural *settlement areas* and the feasibility of other forms of servicing set out in policies 1.6.6.2 and 1.6.6.3.

1.6.6.5 *Partial services* shall only be permitted in the following circumstances:

- a) where they are necessary to address failed *individual on-site sewage services* and *individual on-site water services* in existing development; or
- b) within *settlement areas*, to allow for infilling and minor rounding out of existing development on *partial services* provided that site conditions are suitable for the long-term provision of such services with no *negative impacts*.

Where *partial services* have been provided to address failed services in accordance with subsection (a), infilling on existing lots of record in *rural areas* in municipalities may be permitted where this would represent a logical and financially viable connection to the existing *partial service* and provided that site conditions are suitable for the long-term provision of such services with no *negative impacts*. In accordance with subsection (a), the extension of *partial services* into *rural areas* is only permitted to address failed *individual on-site sewage* and *individual on-site water services* for existing development.

1.6.6.6 Subject to the hierarchy of services provided in policies 1.6.6.2, 1.6.6.3, 1.6.6.4 and 1.6.6.5, planning authorities may allow lot creation only if there is confirmation of sufficient *reserve sewage system capacity* and *reserve*

water system capacity within municipal sewage services and municipal water services or private communal sewage services and private communal water services. The determination of sufficient reserve sewage system capacity shall include treatment capacity for hauled sewage from private communal sewage services and individual on-site sewage services.

- 1.6.6.7 Planning for stormwater management shall:
 - a) <u>be integrated with planning for *sewage and water services* and ensure that systems are optimized, feasible and financially viable over the long term;</u>
 - b) minimize, or, where possible, prevent increases in contaminant loads;
 - c) minimize erosion and changes in water balance, anderosion prepare for the *impacts of a changing climate* through the effective management of stormwater;
 - d) <u>not increase mitigate</u> risks to human health and, safety and, property damage and the environment;
 - e) maximize the extent and function of vegetative and pervious surfaces; and
 - f) promote stormwater management best practices, including stormwater attenuation and re-use, <u>water conservation and efficiency</u>, and low impact development.

1.6.7 Transportation Systems

- 1.6.7.1 *Transportation systems* should be provided which are safe, energy efficient, facilitate the movement of people and goods, and are appropriate to address projected needs.
- 1.6.7.2 Efficient use shallshould be made of existing and planned *infrastructure*, including through the use of *transportation demand management* strategies, where feasible.
- 1.6.7.3 As part of a *multimodal transportation system*, connectivity within and among *transportation systems* and modes should be maintained and, where possible, improved including connections which cross jurisdictional boundaries.
- 1.6.7.4 A land use pattern, density and mix of uses should be promoted that minimize the length and number of vehicle trips and support current and future use of transit and *active transportation*.

This is an unofficial comparison of changes proposed to the *Provincial Policy Statement* prepared <u>by Osler</u> <u>Hoskin Harcourt LLP</u>. Comments on the proposed changes <u>can be made prior to October 20, 2019</u>.

1.6.7.5 Transportation and land use considerations shall be integrated at allstages of the planning process.

1.6.8 Transportation and Infrastructure Corridors

- 1.6.8.1 Planning authorities shall plan for and protect corridors and rights-of-way for *infrastructure*, including transportation, transit and electricity generation facilities and transmission systems to meet current and projected needs.
 - 1.6.8.2 *Major goods movement facilities and corridors* shall be protected for the long term.
 - 1.6.8.3 Planning authorities shall not permit *development* in *planned corridors* that could preclude or negatively affect the use of the corridor for the purpose(s) for which it was identified.

New *development* proposed on *adjacent lands* to existing or *planned corridors* and transportation facilities should be compatible with, and supportive of, the long-term purposes of the corridor and should be designed to avoid, mitigate or minimize negative impacts on and from the corridor and transportation facilities.

- 1.6.8.4 The preservation and reuse of abandoned corridors for purposes that maintain the corridor's integrity and continuous linear characteristics should be encouraged, wherever feasible.
- 1.6.8.5 <u>The co-location of linear *infrastructure* should be promoted, where appropriate.</u>
- 1.6.8.6 When planning for corridors and rights-of-way for significant transportation, electricity transmission, and *infrastructure* facilities, consideration will be given to the significant resources in Section 2: Wise Use and Management of Resources.

1.6.9 Airports, Rail and Marine Facilities

- 1.6.9.1 Planning for land uses in the vicinity of *airports, rail facilities* and *marine facilities* shall be undertaken so that:
 - a) their long-term operation and economic role is protected; and
 - b) *airports, rail facilities* and *marine facilities* and *sensitive land uses* are appropriately designed, buffered and/or separated from each

This is an unofficial comparison of changes proposed to the *Provincial Policy Statement* prepared <u>by Osler</u> <u>Hoskin Harcourt LLP</u>. Comments on the proposed changes <u>can be made prior to October 20, 2019</u>.

other, in accordance with policy 1.2.6.

- 1.6.9.2 *Airports* shall be protected from incompatible land uses and developmentby:
 - a) prohibiting new residential *development* and other sensitive land uses in areas near *airports* above 30 NEF/NEP;
 - b) considering redevelopment of existing residential uses and other sensitive land uses or infilling of residential and other sensitive land uses in areas above 30 NEF/NEP only if it has been demonstrated that there will be no negative impacts on the long-term function of the *airport*; and
 - c) discouraging land uses which may cause a potential aviation safety hazard.

1.6.10 Waste Management

1.6.10.1 Waste management systems need to be provided that are of an appropriate size and type to accommodate present and future requirements, and facilitate, encourage and promote reduction, reuse and recycling objectives. Planning authorities should consider the implications of development and land use patterns on waste generation, management and diversion.

Waste management systems shall be located and designed in accordance with provincial legislation and standards.

1.6.11 Energy Supply

1.6.11.1 Planning authorities should provide opportunities for the development of energy supply including electricity generation facilities and transmission and distribution systems, <u>district energy</u>, and <u>renewable energy systems</u> and <u>alternative energy systems</u> to accommodate current and projected needs.

1.6.11.2Planning authorities should promote renewable energy systems and
alternative energy systems . where feasible, in accordance with
provincial and federal requirements.

1.7 Long-Term Economic Prosperity

- 1.7.1 Long-term economic prosperity should be supported by:
- a) <u>promoting</u> opportunities for economic development and commun ity investment-readiness;
- b) <u>encouraging residential uses to respond to dynamic market-based</u> <u>needs and provide necessary housing supply and range of *housing* <u>options for a diverse workforce;</u></u>
- c) optimizing the long-term availability and use of land, resources,
 infrastructure, electricity generation facilities and transmission and distributionsystems, and public service facilities;
- d) maintaining and, where possible, enhancing the vitality and viability of downtowns and mainstreets;
- e) encouraging a sense of place, by promoting well-designed builtform and cultural planning, and by conserving features that help define character, including *built heritage resources* and *cultural heritage landscapes*;
- *f*) promoting the redevelopment of *brownfield sites;*
- g) providing for an efficient, cost-effective, reliable *multimodal* transportation *system* that is integrated with adjacent systems and those of other jurisdictions, and is appropriate to address projected needs to support the movement of goods and people;
- h) providing opportunities for sustainable tourism development;
- *i*) sustaining and enhancing the viability of the *agricultural system*. <u>through protecting agricultural resources, minimizing</u> land use conflicts, providing opportunities to support local food, and promotingmaintaining and improving the sustainability of *agri-food* <u>network</u>and agri product businesses by protecting agriculturalresources, and minimizing land use conflicts;
- j) promoting energy conservation and providing opportunities fordevelopment of *renewable*increased energy <u>supply</u>systems and *alternative energy systems*, including district energy;
- k) minimizing negative impacts from a changing climate and considering the ecological benefits provided by nature; and
- I) encouraging efficient and coordinated communications and telecommunications infrastructure.

This is an unofficial comparison of changes proposed to the *Provincial Policy Statement* prepared <u>by Osler</u> <u>Hoskin Harcourt LLP</u>. Comments on the proposed changes <u>can be made prior to October 20, 2019</u>.

1.8 Energy Conservation, Air Quality and Climate Change

- 1.8.1 Planning authorities shall support energy conservation and efficiency, improved air quality, reduced greenhouse gas emissions, and <u>preparing for</u> *impacts of a changing climate* change adaptation through land use and development patterns which:
 - a) promote compact form and a structure of nodes and corridors;
 - b) promote the use of *active transportation* and transit in and between residential, employment (including commercial and industrial) and institutional uses and other areas;
 - c) focus major employment, commercial and other travel-intensive land uses on sites which are well served by transit where this exists or is to be developed, or designing these to facilitate the establishment of transit in the future;
 - d) focus freight-intensive land uses to areas well served by major highways, *airports, rail facilities* and *marine facilities*;
 - e) <u>encourage transit-supportive development and intensification</u> <u>to</u> improve the mix of employment and housing uses to shorten commute journeys and decrease transportation congestion;
 - f) promote design and orientation which:maximizes energy efficiency and conservation, and considers the mitigating <u>effects</u> of vegetation; and
 - maximizes opportunities for the use of renewable energy systems

and alternative energy systems; and

g) maximize vegetation within *settlement areas*, where feasible.

2.0 Wise Use and Management of Resources

Ontario's long-term prosperity, environmental health, and social well-being depend on conserving biodiversity, protecting the health of the Great Lakes, and protecting natural heritage, water, agricultural, mineral and cultural heritage and archaeological resources for their economic, environmental and social benefits.

Accordingly:

2.1 Natural Heritage

- 2.1.1 Natural features and areas shall be protected for the long term.
- 2.1.2 The diversity and connectivity of natural features in an area, and the longterm *ecological function* and biodiversity of *natural heritage systems*, should be maintained, restored or, where possible, improved, recognizing linkages between and among *natural heritage features and areas*, *surface water features* and *ground water features*.
- 2.1.3 *Natural heritage systems* shall be identified in Ecoregions 6E & 7E¹, recognizing that *natural heritage systems* will vary in size and form in *settlement areas, rural areas,* and *prime agricultural areas.*
- 2.1.4 *Development* and *site alteration* shall not be permitted in:
 - a) *significant wetlands* in Ecoregions 5E, 6E and 7E¹; and
 - b) significant coastal wetlands.
- 2.1.5 *Development* and *site alteration* shall not be permitted in:
 - a) *significant wetlands* in the Canadian Shield north of Ecoregions 5E, 6E and 7E¹;
 - b) significant woodlands in Ecoregions 6E and 7E (excluding islands in Lake Huron and the St. Marys River)¹;
 - *significant valleylands* in Ecoregions 6E and 7E (excluding islandsin Lake Huron and the St. Marys River)¹;
 - d) *significant wildlife habitat;*
 - e) significant areas of natural and scientific interest; and

This is an unofficial comparison of changes proposed to the *Provincial Policy Statement* prepared <u>by Osler</u> <u>Hoskin Harcourt LLP</u>. Comments on the proposed changes <u>can be made prior to October 20, 2019</u>.

f) *coastal wetlands* in Ecoregions 5E, 6E and 7EthatE¹ that are not subject to policy 2.1.4(b)

unless it has been demonstrated that there will be no *negative impacts* on the natural features or their *ecological functions*.

¹ Ecoregions 5E, 6E and 7E are shown on Figure 1.

- 2.1.6 Development and site alteration shall not be permitted in fish habitat except in accordance with provincial and federal requirements.
- 2.1.7 *Development* and *site alteration* shall not be permitted in *habitat of endangered species and threatened species,* except in accordance with *provincial and federal requirements.*
- 2.1.8 *Development* and *site alteration* shall not be permitted on *adjacent lands* to the *natural heritage features and areas* identified in policies 2.1.4, 2.1.5, and 2.1.6 unless the *ecological function* of the *adjacent lands* has been evaluated and it has been demonstrated that there will be no *negative impacts* on the natural features or on their *ecological functions*.
- *2.1.9* Nothing in policy 2.1 is intended to limit the ability of *agricultural uses* to continue.
- 2.1.10 <u>Municipalities may choose to manage *wetlands* not subject to policy 2.1.4 and 2.1.5, in accordance with guidelines developed by the Province.</u>

2.2 Water

- 2.2.1 Planning authorities shall protect, improve or restore the *quality and quantity of water* by:
 - a) using the *watershed* as the ecologically meaningful scale for integrated and long-term planning, which can be a foundation for considering cumulative impacts of development;
 - b) minimizing potential *negative impacts*, including cross-jurisdictional and cross-*watershed* impacts;
 - c) <u>evaluating and preparing for the impacts of a changing climate to</u> water resource systems at the watershed level;

¹ Ecoregions 5E, 6E and 7E are shown on Figure 1.

- d) identifying water resource systems consisting of *ground water features, hydrologic functions, natural heritage features and areas,* and *surface water features* including shoreline areas, which are necessary for the ecological and hydrological integrity of the *watershed*;
- e) maintaining linkages and related functions among *ground water features, hydrologic functions, natural heritage features and areas,* and *surface water features* including shoreline areas;
- f) implementing necessary restrictions on *development* and *site alteration* to:
 - 1. protect all municipal drinking water supplies and *designated vulnerable areas*; and
 - 2. protect, improve or restore *vulnerable* surface and ground water, *sensitive surface water features* and *sensitive ground water features*, and their *hydrologic functions*;
- g) planning for efficient and sustainable use of water resources, through practices for water conservation and sustaining water quality;
- h) ensuring consideration of environmental lake capacity, where applicable; and
- ensuring stormwater management practices minimize stormwater volumes and contaminant loads, and maintain or increase the extent of vegetative and pervious surfaces.
- 2.2.2 *Development* and *site alteration* shall be restricted in or near *sensitive surface water features* and *sensitive ground water features* such that these features and their related *hydrologic functions* will be protected, improved or restored.

Mitigative measures and/or alternative development approaches may be required in order to protect, improve or restore *sensitive surface water features, sensitive ground water features,* and their *hydrologic functions.*

2.3 Agriculture

2.3.1 *Prime agricultural areas* shall be protected for long-term use for agriculture.

Prime agricultural areas are areas where prime agricultural lands predominate. Specialty crop areas shall be given the highest priority for This is an unofficial comparison of changes proposed to the Provincial Policy Statement prepared by Osler <u>Hoskin Harcourt LLP</u>. Comments on the proposed changes <u>can be made prior to October 20, 2019</u>. protection, followed by Canada Land Inventory Class 1, 2, and 3 lands, and any associated Class 4 through 7 lands within the *prime agricultural area*, in this order of priority.

2.3.2 Planning authorities shall designate *prime agricultural areas* and *specialty crop areas* in accordance with guidelines developed by the Province, as amended from time to time.

Planning authorities are encouraged to use an *agricultural system* approach to maintain and enhance the geographic continuity of the agricultural land base and the functional and economic connections to the *agri-food network*.

2.3.3 Permitted Uses

2.3.3.1 In *prime agricultural areas*, permitted uses and activities are: *agricultural uses, agriculture-related uses* and *on-farm diversified uses*.

Proposed *agriculture-related uses* and *on-farm diversified uses* shall be compatible with, and shall not hinder, surrounding agricultural operations. Criteria for these uses may be based on guidelines developed by the Province or municipal approaches, as set out in municipal planning documents, which achieve the same objectives.

- 2.3.3.2 In *prime agricultural areas*, all types, sizes and intensities of *agricultural uses* and *normal farm practices* shall be promoted and protected in accordance with provincial standards.
- 2.3.3.3 New land uses, <u>in *prime agricultural areas,*</u> including the creation of lots, and new or expanding livestock facilities shall comply with the *minimum distance separation formulae*.

2.3.4 Lot Creation and Lot Adjustments

- 2.3.4.1 Lot creation in *prime agricultural areas* is discouraged and may only be permitted for:
 - a) *agricultural uses*, provided that the lots are of a size appropriate for the type of agricultural use(s) common in the area and are sufficiently large to maintain flexibility for future changes in the type or size of agricultural operations;
 - b) *agriculture-related uses,* provided that any new lot will be limited to a minimum size needed to accommodate the use and appropriate

sewage and water services;

- c) a *residence surplus to a farming operation* as a result offarm consolidation, provided that:
 - 1. the new lot will be limited to a minimum size needed to accommodate the use and appropriate *sewage and water services*; and
 - 2. the planning authority ensures that new residential dwellings are prohibited on any remnant parcel of farmland created by the severance. The approach used to ensure that no new residential dwellings are permitted on the remnant parcel may be recommended by the Province, or based on municipal approaches which achieve the same objective; and
- d) *infrastructure*, where the facility or corridor cannot be accommodated through the use of easements or rights-of-way.
- 2.3.4.2 Lot adjustments in *prime agricultural areas* may be permitted for *legal or technical reasons*.
- 2.3.4.3 The creation of new residential lots in *prime agricultural areas* shall not be permitted, except in accordance with policy 2.3.4.1(c).

2.3.5 Removal of Land from Prime Agricultural Areas

2.3.5.1 Planning authorities may only exclude land from *prime agricultural areas* for expansions of or identification of *settlement areas* in accordance with policy 1.1.3.8.

2.3.6 Non-Agricultural Uses in Prime Agricultural Areas

- 2.3.6.1 Planning authorities may only permit non-agricultural uses in *prime agricultural areas* for:
 - a) extraction of *minerals, petroleum resources* and *mineral* aggregate resources, in accordance with policies 2.4 and 2.5; or
 - b) limited non-residential uses, provided that all of the following are demonstrated:
 - 1. the land does not comprise a *specialty crop area*;
 - the proposed use complies with the minimum distance separation formulae;
 - 2. there is an identified need within the planning horizon provided

for in policy 1.1.2 for additional land to be designated to accommodate the proposed use; and

- 3. alternative locations have been evaluated, and
 - i. there are no reasonable alternative locations which avoid *prime agricultural areas*;and;
 - ii. there are no reasonable alternative locations in *prime agricultural areas* with lower priority agricultural lands.
- 2.3.6.2 Impacts from any new or expanding non-agricultural uses on surrounding agricultural operations and lands are to be <u>avoided</u>, <u>and where avoidance is</u> <u>not possible</u>, <u>minimized and</u> mitigated to the extent feasible <u>and informed by</u> <u>provincial guidelines</u>.

2.4 Minerals and Petroleum

24.1 *Minerals* and *petroleum resources* shall be protected for long-term use.

2.4.2 Protection of Long-Term Resource Supply

- 2.4.2.1 *Mineral mining operations* and *petroleum resource operations* shall be identified and protected from *development* and activities that would preclude or hinder their expansion or continued use or which would be incompatible for reasons of public health, public safety or environmental impact.
- 24.22 Known *mineral deposits*, known *petroleum resources* and *significant areas of mineral potential* shall be identified and *development* and activities in these resources or on *adjacent lands* which would preclude or hinder the establishment of new operations or access to the resources shall only be permitted if:
 - a) resource use would not be feasible; or
 - b) the proposed land use or development serves a greater long-term public interest; and
 - c) issues of public health, public safety and environmental impact are addressed.

2.4.3 Rehabilitation

2.4.3.1 Rehabilitation to accommodate subsequent land uses shall be required after extraction and other related activities have ceased. Progressive

rehabilitation should be undertaken wherever feasible.

2.4.4 Extraction in Prime Agricultural Areas

2.4.4.1 Extraction of *minerals* and *petroleum resources* is permitted in *prime agricultural areas* provided that the site will be rehabilitated.

2.5 Mineral Aggregate Resources

2.5.1 *Mineral aggregate resources* shall be protected for long-term use and, where provincial information is available, *deposits of mineral aggregate resources* shall be identified.

2.5.2 Protection of Long-Term Resource Supply

2.5.2.1 As much of the *mineral aggregate resources* as is realistically possible shall be made available as close to markets as possible.

Demonstration of need for *mineral aggregate resources*, including any type of supply/demand analysis, shall not be required, notwithstanding the availability, designation or licensing for extraction of *mineral aggregate resources* locally or elsewhere.

2.5.2.2 Extraction shall be undertaken in a manner which minimizes social, economic and environmental impacts.

Outside of the *Greenbelt Area*, extraction may be considered in the natural heritage features listed in section 2.1.5, 2.1.6 and 2.1.7, provided that the long-term rehabilitation can demonstrate no *negative impacts* on the natural features or their *ecological functions*.

2.5.2.3 *Mineral aggregate resource conservation* shall be undertaken, including through the use of accessory aggregate recycling facilities within operations, wherever feasible.

- 2.5.2.4 *Mineral aggregate operations* shall be protected from *development* and activities that would preclude or hinder their expansion or continued use or which would be incompatible for reasons of public health, public safety or environmental impact. Existing *mineral aggregate operations* shall be permitted to continue without the need for official plan amendment, rezoning or development permit under the *Planning Act*. <u>Where the</u> *Aggregate Resources Act* applies, processes under the *Aggregate Resources Act* shall address the depth of extraction of new or existing *mineral aggregate operations* or their expansions. When a license for extraction or operation ceases to exist, policy 2.5.2.5 continues to apply.
- 2.5.2.5 In known *deposits of mineral aggregate resources* and on *adjacent lands*, *development* and activities which would preclude or hinder the establishment of new operations or access to the resources shall onlybe permitted if:
 - a) resource use would not be feasible; or
 - b) the proposed land use or development serves a greater long-term public interest; and
 - c) issues of public health, public safety and environmental impact are addressed.

2.5.3 Rehabilitation

- 2.5.3.1 Progressive and final rehabilitation shall be required to accommodate subsequent land uses, to promote land use compatibility, to recognize the interim nature of extraction, and to mitigate negative impacts to the extent possible. Final rehabilitation shall take surrounding land use and approved land use designations into consideration.
- 2.5.3.2 *Comprehensive rehabilitation* planning is encouraged where there is a concentration of mineral aggregate operations.
- 2.5.3.3 In parts of the Province not designated under the *Aggregate Resources Act*, rehabilitation standards that are compatible with those under the Act should be adopted for extraction operations on private lands.

This is an unofficial comparison of changes proposed to the *Provincial Policy Statement* prepared <u>by Osler</u> <u>Hoskin Harcourt LLP</u>. Comments on the proposed changes <u>can be made prior to October 20, 2019</u>.

2.5.4 Extraction in Prime Agricultural Areas

2.5.4.1 In *prime agricultural areas*, on *prime agricultural land*, extraction of *mineral aggregate resources* is permitted as an interim use provided that the site will be rehabilitated back to an *agricultural condition*.

Complete rehabilitation to an *agricultural condition* is not required if:

- a) outside of a *specialty crop area*, there is a substantial quantity of *mineral aggregate resources* below the water table warranting extraction, or the depth of planned extraction in a quarry makes restoration of pre- extraction agricultural capability unfeasible;
- b) in a *specialty crop area*, there is a substantial quantity of *high quality mineral aggregate resources* below the water table warranting extraction, and the depth of planned extraction makes restoration of pre- extraction agricultural capability unfeasible;
- c) other alternatives have been considered by the applicant and found unsuitable. The consideration of other alternatives shall include resources in areas of Canada Land Inventory Class 4 through 7 lands, resources on lands identified as *designated growth areas*, and reso`urces on *prime agricultural lands* where rehabilitation is feasible. Where no other alternatives are found, *prime agricultural lands* shall be protected in this order of priority: *specialty crop areas*, Canada Land Inventory Class 1, 2 and 3 lands; and
- d) agricultural rehabilitation in remaining areas is maximized.

2.5.5 Wayside Pits and Quarries, Portable Asphalt Plants and Portable Concrete Plants

2.5.5.1 *Wayside pits and quarries, portable asphalt plants* and *portable concrete plants* used on public authority contracts shall be permitted, without the need for an official plan amendment, rezoning, or development permitunder the *Planning Act* in all areas, except those areas of existing development or particular environmental sensitivity which have been determined to be incompatible with extraction and associated activities.

This is an unofficial comparison of changes proposed to the *Provincial Policy Statement* prepared <u>by Osler</u> <u>Hoskin Harcourt LLP</u>. Comments on the proposed changes <u>can be made prior to October 20, 2019</u>.

2.6 Cultural Heritage and Archaeology

- 26.1 Significant built heritage resources and significant cultural heritage landscapes shall be conserved.
- 2.62 *Development* and *site alteration* shall not be permitted on lands containing *archaeological resources* or *areas of archaeological potential* unless *significant archaeological resources* have been *conserved*.
- 263 Planning authorities shall not permit *development* and *site alteration* on *adjacent lands* to *protected heritage property* except where the proposed *development* and *site alteration* has been evaluated and it has been demonstrated that the *heritage attributes* of the *protected heritage property* will be *conserved*.
- 26.4 Planning authorities should consider and promote archaeological management plans and cultural plans in conserving cultural heritage and archaeological resources.
- 26.5 Planning authorities shall<u>engage with Indigenous communities and consider-</u> the<u>their</u> interests of Aboriginal communities in conservingwhen <u>identifying</u>, protecting and managing cultural heritage and archaeological resources.

This is an unofficial comparison of changes proposed to the *Provincial Policy Statement* prepared <u>by Osler</u> <u>Hoskin Harcourt LLP</u>. Comments on the proposed changes <u>can be made prior to October 20, 2019</u>.

3.0 Protecting Public Health and Safety

(Note: policies in this section related to natural hazards are subject to ongoing review by the Province's Special Advisor on flooding. Further changes may be considered as a result of this review)

Ontario's long-term prosperity, environmental health and social well-being depend on reducing the potential for public cost or risk to Ontario's residents from natural or human- made hazards.

Development shall be directed away from areas of natural or human-made hazards where there is an unacceptable risk to public health or safety or of property damage, and not create new or aggravate existing hazards.

Accordingly:

3.1 Natural Hazards

- 3.1.1 Development shall generally be directed to areas outside of:
 - a) *hazardous lands* adjacent to the shorelines of the *Great Lakes St. Lawrence River System* and *large inland lakes* which are impacted by *flooding hazards, erosion hazards* and/or *dynamic beach hazards*;
 - b) hazardous lands adjacent to river, stream and small inland lake systems which are impacted by flooding hazards and/or erosion hazards; and
 - c) hazardous sites.
- 3.1.2 *Development* and *site alteration* shall not be permitted within:
 - a) the *dynamic beach hazard*;
 - b) defined portions of the flooding hazard along connecting channels (the St. Marys, St. Clair, Detroit, Niagara and St. Lawrence Rivers);
 - c) areas that would be rendered inaccessible to people and vehicles during times of *flooding hazards, erosion hazards* and/or *dynamic beach hazards,* unless it has been demonstrated that the site has safe access appropriate for the nature of the *development* and the natural hazard; and
 - d) a *floodway* regardless of whether the area of inundation contains high points of land not subject to flooding.

This is an unofficial comparison of changes proposed to the *Provincial Policy Statement* prepared <u>by Osler</u> <u>Hoskin Harcourt LLP</u>. Comments on the proposed changes <u>can be made prior to October 20, 2019</u>.

- 3.1.3 Planning authorities shall <u>considerprepare</u> for the <u>potential</u> *impacts of* <u>a</u> <u>changing</u> climate <u>change</u> that may increase the risk associated with natural hazards.
- 3.1.4 Despite policy 3.1.2, *development* and *site alteration* may be permitted in certain areas associated with the *flooding hazard* along *river*, *stream and small inland lake systems*:
 - a) in those exceptional situations where a *Special Policy Area* has been approved. The designation of a *Special Policy Area*, and any change or modification to the official plan policies, land use designations or boundaries applying to *Special Policy Area* lands, must be approved by the Ministers of Municipal Affairs and Housing and Natural Resources prior to the approval authority approving such changes or modifications; or
 - b) where the *development* is limited to uses which by their nature must locate within the *floodway*, including flood and/or erosion control works or minor additions or passive non-structural uses which do not affect flood flows.
- 3.1.5 *Development* shall not be permitted to locate in *hazardous lands* and *hazardous sites* where the use is:
 - a) an *institutional use* including hospitals, long-term care homes, retirement homes, pre-schools, school nurseries, day cares and schools;
 - b) an *essential emergency service* such as that provided by fire, police and ambulance stations and electrical substations; or
 - c) uses associated with the disposal, manufacture, treatment or storage of *hazardous substances*.
- 3.1.6 Where the *two zone concept* for *flood plains* is applied, *development* and *site alteration* may be permitted in the *flood fringe*, subject to appropriate floodproofing to the *flooding hazard* elevation or another *flooding hazard* standard approved by the Minister of Natural Resources.
- 3.1.7 Further to policy 3.1.6, and except as prohibited in policies 3.1.2 and 3.1.5, *development* and *site alteration* may be permitted in those portions of *hazardous lands* and *hazardous sites* where the effects and risk to public safety are minor, could be mitigated in accordance with provincial standards,

This is an unofficial comparison of changes proposed to the *Provincial Policy Statement* prepared <u>by Osler</u> <u>Hoskin Harcourt LLP</u>. Comments on the proposed changes <u>can be made prior to October 20, 2019</u>.

and where all of the following are demonstrated and achieved:

- a) *development* and *site alteration* is carried out in accordance with *floodproofing standards, protection works standards,* and *access standards;*
- b) vehicles and people have a way of safely entering and exiting the area during times of flooding, erosion and other emergencies;
- c) new hazards are not created and existing hazards are not aggravated; and
- d) no adverse environmental impacts will result.
- 3.1.8 *Development* shall generally be directed to areas outside of lands that are unsafe for *development* due to the presence of *hazardous forest types for wildland fire*.

Development may however be permitted in lands with *hazardous forest types for wildland fire* where the risk is mitigated in accordance with *wildland fire assessment and mitigation standards.*

3.2 Human-Made Hazards

- 3.2.1 Development on, abutting or adjacent to lands affected by *mine hazards; oil, gas and salt hazards;* or former *mineral mining operations, mineral aggregate operations* or *petroleum resource operations* may be permitted only if rehabilitation or other measures to address and mitigate known or suspected hazards are under way or have been completed.
- 3.2.2 Sites with contaminants in land or water shall be assessed and remediated as necessary prior to any activity on the site associated with the proposed use such that there will be no *adverse effects*.
- 3.2.3 <u>Planning authorities should support, where feasible, on-site and local re-use</u> of excess soil through planning and development approvals while protecting <u>human health and the environment.</u>

This is an unofficial comparison of changes proposed to the *Provincial Policy Statement* prepared <u>by Osler</u> <u>Hoskin Harcourt LLP</u>. Comments on the proposed changes <u>can be made prior to October 20, 2019</u>.

4.0 Implementation and Interpretation

- **4.1** This Provincial Policy Statement applies to all decisions in respect of the exercise of any authority that affects a planning matter made on or after <u>April 30, 2014 < DATE ></u>.
- 4.2 In accordance with section 3 of the *Planning Act*, a decision of the council of a municipality, a local board, a planning board, a minister of the Crown and a ministry, board, commission or agency of the government, including the Municipal Board, in respect of the exercise of any authority that affects a planning matter, "shall be consistent with" this Provincial Policy Statement This Provincial Policy Statement shall be read in its entirety and all relevant policies are to be applied to each situation.

Comments, submissions or advice that affect a planning matter that are provided by the council of a municipality, a local board, a planning board, a minister or ministry, board, commission or agency of the government "shall be consistent with" this Provincial Policy Statement.

- **4.3** This Provincial Policy Statement shall be implemented in a manner that is consistent with the recognition and affirmation of existing Aboriginal and treaty rights in section 35 of the *Constitution Act, 1982*.
- 4.4 This Provincial Policy Statement shall be readimplemented in its entirety and all relevant policies are to be applied to each situation<u>a manner</u> that is consistent with Ontario Human Rights Code and the Canadian Charter of Rights and Freedoms.
- **4.5** In implementing the Provincial Policy Statement, the Minister of Municipal Affairs and Housing may take into account other considerations when making decisions to support strong communities, a clean and healthy environment and the economic vitality of the Province.
 - **4.6** This Provincial Policy Statement shall be implemented in a manner that is consistent with the Ontario Human Rights Code and the Canadian-Charter of Rights and Freedoms.
- **4.6** The official plan is the most important vehicle for implementation of this Provincial Policy Statement. Comprehensive, integrated and long-term planning is best achieved through official plans.

Official plans shall identify provincial interests and set out appropriate land This is an unofficial comparison of changes proposed to the *Provincial Policy Statement* prepared <u>by Osler</u> <u>Hoskin Harcourt LLP</u>. Comments on the proposed changes <u>can be made prior to October 20, 2019</u>. use designations and policies. To determine the significance of some natural heritage features and other resources, evaluation may be required.

Official plans should also coordinate cross boundary matters to complement the actions of other planning authorities and promote mutually beneficial solutions. Official plans shall provide clear, reasonable and attainable policies to protect provincial interests and direct development to suitable areas.

In order to protect provincial interests, planning authorities shall keep their official plans up-to-date with this Provincial Policy Statement. The policies of this Provincial Policy Statement continue to apply after adoption and approval of an official plan.

- 4.8 Zoning and development permit by-laws are important for implementation of this Provincial Policy Statement. Planning authorities shall keep theirzoning and development permit by-laws up-to-date with their official plansand this Provincial Policy Statement.
- 4.9 The policies of this Provincial Policy Statement represent minimumstandards. This Provincial Policy Statement does not prevent planningauthorities and decision-makers from going beyond the minimumstandards established in specific policies, unless doing so would conflictwith any policy of this Provincial Policy Statement.
- 4.10 A wide range of legislation, regulations, policies, and plans may apply todecisions with respect to *Planning Act* applications. In some cases, a *Planning Act* proposal may also require approval under other legislation or regulation, and policies and plans issued under other legislation may also apply.
- 4.11 In addition to land use approvals under the *Planning Act, infrastructure* mayalso require approval under other legislation and regulations. An environmental assessment process may be applied to new *infrastructure*and modifications to existing *infrastructure* under applicable legislation.

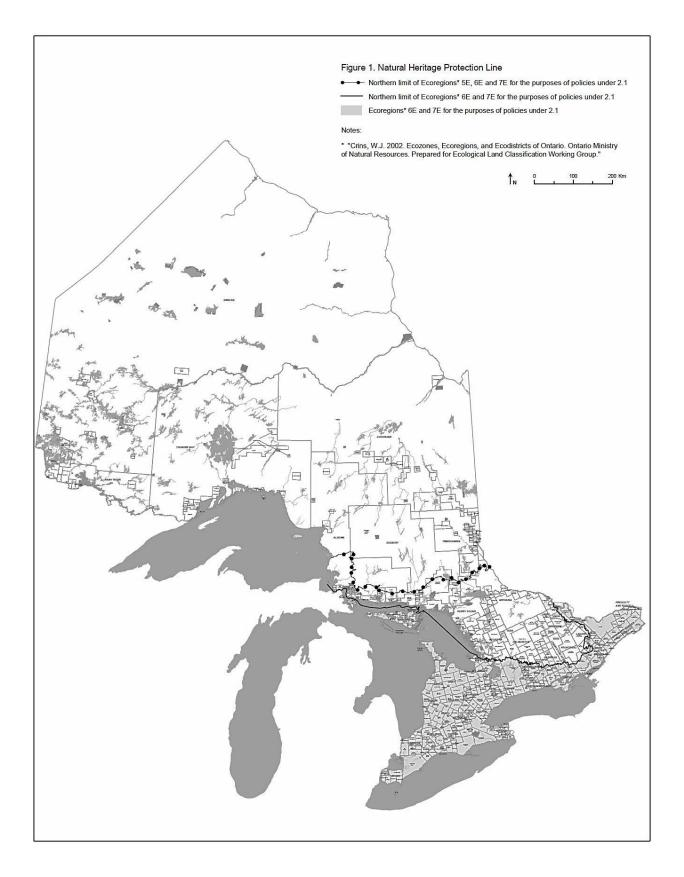
There may be circumstances where land use approvals under the *Planning Act* may be integrated with approvals under other legislation, for example, integrating the planning processes and approvals under the *Environmental Assessment Act* and the *Planning Act*, provided the intent and requirements of both Acts are met.

4.12 Provincial plans shall be read in conjunction with this Provincial Policy-Statement and take precedence over policies in this Provincial Policy-Statement to the extent of any conflict, except where legislation-

establishing provincial plans provides otherwise. Examples of these are plans created under the Niagara Escarpment Planning and Development Act, the Ontario Planning and Development Act, 1994, the Oak Ridges-Moraine Conservation Act, 2001, the Greenbelt Act, 2005 and the Places to Grow Act, 2005.

- 4.13 Within the Great Lakes St. Lawrence River Basin, there may becircumstances where planning authorities should consider agreements related to the protection or restoration of the Great Lakes - St. Lawrence River Basin. Examples of these agreements include Great Lakes agreements between Ontario and Canada, between Ontario, Quebec and the Great Lakes States of the United States of America, and between Canada and the United States of America.
- **4.7** Planning authorities shall take action to support increased housing supply and facilitate a timely and streamlined process for local developmentby:
 - a) identifying and fast-tracking priority applications which support housing and job-related growth and development; and
 - b) reducing the time needed to process residential and priority applications to the extent practical.
- **4.8** The Province, in consultation with municipalities, other public bodies and stakeholders shall identify performance indicators for measuring the effectiveness of some or all of the policies. The Province shall monitor their implementation, including reviewing performance indicators concurrent with any review of this Provincial Policy Statement.
- **4.9** Municipalities are encouraged to establish performance indicators to monitor and report on the implementation of the policies in their official plans, in accordance with any reporting requirements, data standards and any other guidelines that may be issued by the Minister.

This is an unofficial comparison of changes proposed to the *Provincial Policy Statement* prepared <u>by Osler</u> <u>Hoskin Harcourt LLP</u>. Comments on the proposed changes <u>can be made prior to October 20, 2019</u>.



Access standards: means methods or procedures to ensure safe vehicular and pedestrian movement, and access for the maintenance and repair of protection works, during times of *flooding hazards, erosion hazards* and/or *other water-related hazards*.

Active transportation: means humanpowered travel, including but not limited to, walking, cycling, inline skating and travel with the use of mobility aids, including motorized wheelchairs and other power-assisted devices moving at a comparable speed.

Adjacent lands: means

- a) for the purposes of policy 1.6.8.3, those lands contiguous to existing or planned corridors and transportation facilities where *development* would have a negative impact on the corridor or facility. The extent of the *adjacent lands* may be recommended in guidelines developed by the Province or based on municipal approaches that achieve the same objectives;
- b) for the purposes of policy 2.1.8, those lands contiguous to a specific *natural heritage feature or area* where it is likely that *development* or *site alteration* would have a *negative impact* on the feature or area. The extent of the *adjacent lands* may be recommended by the Province or based on municipal approaches which achieve the same

objectives;

- c) for the purposes of policies 2.4.2.2 and 2.5.2.5, those lands contiguous to lands on the surface of known *petroleum resources, mineral deposits,* or *deposits of mineral aggregate resources* where it is likely that *development* would constrain future access to the resources. The extent of the *adjacent lands* may be recommended by the Province; and
- d) for the purposes of policy 2.6.3, those lands contiguous to a *protected heritage property* or as otherwise defined in the municipal official plan.

Adverse effects: as defined in the *Environmental Protection Act*, means one or more of:

- a) impairment of the quality of the natural environment for any use that can be made of it;
- b) injury or damage to property or plant or animal life;
- c) harm or material discomfort to any person;
- d) an adverse effect on the health of any person
- e) impairment of the safety of any person;
- f) rendering any property or plant or animal life unfit for human use;
- g) loss of enjoyment of normal use of property; and
- h) interference with normal conductof business

Affordable: means

- a) in the case of ownership housing, the least expensive of:
 - housing for which the purchase price results in annual accommodation costs which do not exceed 30 percent of gross annual household income for *low* and moderate income households; or
 - 2. housing for which the purchase price is at least 10 percent below the average purchase price of a resale unit in the *regional market area*;
- b) in the case of rental housing, the least expensive of:
 - a unit for which the rent does not exceed 30 percent of gross annual household income for *low* and moderate income households; or
 - 2. a unit for which the rent is at or below the average market rent of a unit in the *regional market area*.

Agricultural condition: means

a) in regard to *specialty crop areas*, a condition in which substantially the same areas and same average soil capability for agriculture are restored, the same range and productivity of specialty crops common in the area can be achieved, and, where applicable, the microclimate on which the site and surrounding area may be dependent for specialty crop production will be maintained or restored; and b) in regard to *prime agricultural land* outside of *specialty crop areas*, a condition in which substantially the same areas and same average soil capability for agriculture are restored.

Agricultural System: A system comprised of a group of inter-connected elements that collectively create a viable, thriving agricultural sector. It has two components:

- a) an agricultural land base comprised of prime agricultural areas, including specialty crop areas, and rural lands that together create a continuous productive land base for agriculture; and
- b) an agri-food network which includes infrastructure, services, and assets important to the viability of the agrifood sector.

Agricultural uses: means the growing of crops, including nursery, biomass, and horticultural crops; raising of livestock; raising of other animalsfor food, fur or fibre, including poultry and fish; aquaculture; apiaries; agroforestry; maple syrup production; and associated on-farm buildings and structures, including, but not limited to livestock facilities, manure storages, value-retaining facilities, and accommodation for full-time farm labour when the size and nature of the operation requires additional employment.

This is an unofficial comparison of changes proposed to the *Provincial Policy Statement* prepared <u>by Osler</u> <u>Hoskin Harcourt LLP</u>. Comments on the proposed changes <u>can be made prior to October 20, 2019</u>.

Agri-food network: Within the Agricultural System, a network that includes elements important to the viability of the agri-food sector such as regional infrastructure and transportation networks; on-farm buildings and infrastructure; agricultural services, farm markets, distributors, and primary processing; and vibrant, agriculture-supportive communities.

Agri-tourism uses: means those farmrelated tourism uses, including limited accommodation such as a bed and breakfast, that promote the enjoyment, education or activities related to the farm operation.

Agriculture-related uses: means those farm- related commercial and farmrelated industrial uses that are directly related to farm operations in the area, support agriculture, benefit from being in close proximity to farm operations, and provide direct products and/or services to farm operations as a primary activity.

Airports: means all Ontario airports, including designated lands for future airports, with Noise Exposure Forecast (NEF)/Noise Exposure Projection (NEP) mapping.

Alternative energy system: means a system that uses sources of energy or energy conversion processes to produce power, heat and/or cooling that significantly reduces the amount of harmful emissions to the environment (air, earth and water) when compared to conventional energy systems.

Archaeological resources: includes artifacts, archaeological sites, marine archaeological sites, as defined under the Ontario Heritage Act. The identification and evaluation of such resources are based upon archaeological fieldwork undertaken in accordance with the Ontario Heritage Act.

Areas of archaeological potential:

means areas with the likelihood to contain *archaeological resources*.-<u>MethodsCriteria</u> to identify archaeological potential are established by the Province, but municipal approaches which achieve the same objectives may also be used. The Ontario Heritage Act requires archaeological potential to be confirmed by a licensed archaeologist through archaeological_assessment and/or fieldwork.

Areas of mineral potential: means areas favourable to the discovery of *mineral deposits* due to geology, the presence of known *mineral deposits* or other technical evidence.

Areas of natural and scientific interest (ANSI): means areas of land and water containing natural landscapes or features that have been identified as having life science or earth science values related to protection, scientific study or education

Brownfield sites: means undeveloped or previously developed properties that may be contaminated. They are usually

This is an unofficial comparison of changes proposed to the *Provincial Policy Statement* prepared by Osler <u>Hoskin Harcourt LLP</u>. Comments on the proposed changes <u>can be made prior to October 20, 2019</u>.

but not exclusively, former industrial or commercial properties that may be underutilized, derelict or vacant.

Built heritage resource: means a building, structure, monument, installation or any manufactured <u>or</u> <u>constructed part or</u> remnant that contributes to a property's cultural heritage value or interest as identified by a community, including an <u>AboriginalIndigenous</u> community. <u>Most built heritage resources are</u> <u>generally</u> located on property that has been designated under Parts IV or V of the *Ontario Heritage Act*, or <u>has</u> <u>been included on local, provincial, federal and/or federal international</u> registers.

Coastal wetland: means

- a) any *wetland* that is located on one of the Great Lakes or their connecting channels (Lake St. Clair, St. Marys, St. Clair, Detroit, Niagara and St. Lawrence Rivers); or
- b) any other *wetland* that is on a tributary to any of the above-specified water bodies and lies, either wholly or in part, downstream of a line located 2 kilometres upstream of the 1:100 year floodline (plus wave run-up) of the large water body to which the tributary is connected.

Comprehensive rehabilitation: means rehabilitation of land from which *mineral aggregate resources* have been extracted that is coordinated and complementary, to the extent possible,

with the rehabilitation of other sites in an area where there is a high concentration of *mineral aggregate operations*.

Comprehensive review: means

- a) for the purposes of policies 1.1.3.8, <u>1.1.3.9</u> and 1.3.2.2, an official plan review which is initiated by a planning authority, or an official plan amendment which is initiated or adopted by a planning authority, which:
 - is based on a review of population and employment projections and which reflect projections and allocations by upper-tier municipalities and *provincial plans*, where applicable; considers alternative directions for growth or development; and determines how best to accommodate the development while protecting provincial interests;
 - 2. utilizes opportunities to accommodate projected growth or development through *intensification* and *redevelopment*; and considers physical constraints to accommodating the proposed development within existing *settlement area* boundaries;
 - is integrated with planning for infrastructure and public service facilities, and considers financial viability over the life cycle of these assets, which may be demonstrated through asset management planning;

- confirms sufficient water quality, quantity and assimilative capacity of receiving water are available to accommodate the proposed development;
- 5. confirms that sewage and water services can be provided in accordance with policy 1.6.6; and
- b) 6. considers cross-jurisdictional issues.

for the purposes of policy 1.1.6, means a review undertaken by a planning authority or comparable body which:

- addresses long-term population projections, *infrastructure* requirements and related matters;
- confirms that the lands to be developed do not comprise specialty crop areas in accordance with policy 2.3.2;and
- 3. considers cross-jurisdictional issues.

In undertaking a *comprehensive review* the level of detail of the assessment should correspond with the complexity and scale of the settlement boundary or development proposal. **Conserved:** means the identification, protection, management and use of *built heritage resources, cultural heritage landscapes* and *archaeological resources* in a manner that ensures their cultural heritage value or interest is retained under the *Ontario Heritage Act*. This may be achieved by the implementation of recommendations set out in a conservation plan, archaeological assessment, and/or heritage impact assessment<u>that has been</u> approved or adopted by the planning authority or decision-maker. Mitigative measures and/or alternative development approaches can be included in these plans and assessments.

Cultural heritage landscape:

means a defined geographical area that may have been modified by human activity and is identified as having cultural heritage value or interest by a community, including an Aboriginal Indigenous community. The area may involveinclude features such as_ buildings, structures, spaces, views, archaeological sites or natural elements that are valued together for their interrelationship, meaning or association. Examples may include, but are not limited to, heritage conservation districts designated<u>Cultura</u>l heritage *landscapes* may <u>be properties</u> that have been determined to have cultural heritage value or interest under the Ontario Heritage Actvillages, parks, gardens, battlefields, mainstreets and neighbourhoods, cemeteries, trailways, viewsheds, natural areas and industrial complexes of heritage significance; and areas recognized by, or have been included on federal and/or international designation authorities (e.g. a National Historic-Site or District designation, or a **UNESCO World Heritage** Site)registers, or protected through official plan, zoning by-law, or other land use planning mechanisms.;

Defined portions of the flooding hazard along connecting channels: means those areas which are critical to the conveyance of the flows associated with the one hundred year flood level along the St. Marys, St. Clair, Detroit, Niagara and St. Lawrence Rivers, where development or site alteration will create flooding hazards, cause updrift and/or downdrift impacts and/or cause adverse environmental impacts.

Deposits of mineral aggregate resources: means

aggregate resources: means an area of identified *mineral aggregate resources*, as delineated in Aggregate Resource Inventory Papers or comprehensive studies prepared using evaluation procedures established by the Province for surficial and bedrock resources, as amended from time to time, that has a sufficient quantity and quality to warrant present or future extraction.

Designated and available:

means lands designated in the official plan for urban residential use. For municipalities where more detailed official plan policies (e.g. secondary plans) are required before development applications can be considered for approval, only lands that have commenced the more detailed planning process are considered to be *designated and available* for the purposes of this definition.

Designated growth areas:

means lands within *settlement areas* designated in an official plan for growth over the longterm planning horizon provided in policy 1.1.2, but which have not yet been fully developed. *Designated growth* *areas* include lands which are *designated and available* for residential growth in accordance with policy 1.4.1(a), as well as lands required for employment and other uses.

Designated vulnerable area: means areas defined as vulnerable, in accordance with provincial standards, by virtue of their importance as a drinking water source.

Development: means the creation of a new lot, a change in land use, or the construction of buildings and structures requiring approval under the *Planning Act*, but does not include:

- activities that create or maintain *infrastructure* authorized under an environmental assessment process;
- b) works subject to the Drainage Act; or
- c) for the purposes of policy 2.1.4(a), underground or surface mining of *minerals* or advanced exploration on mining lands in *significant areas of mineral potential* in Ecoregion 5E, where advanced exploration has the same meaning as under the *Mining Act*. Instead, those matters shall be subject to policy 2.1.5(a).

Dynamic beach hazard: means areas of inherently unstable accumulations of shoreline sediments along the *Great Lakes* -*St. Lawrence River System* and *large inland lakes*, as identified by provincial standards, as amended from time to time. The *dynamic beach hazard* limit consists of the *flooding hazard* limit plus a dynamic beach allowance.

Ecological function:

means the natural processes, products or services that living and non-living environments provide or perform within or between species, ecosystems and landscapes. These may include biological, physical and socioeconomic interactions.

Employment area:

means those areas designated in an official plan for clusters of business and economic activities including, but not limited to, manufacturing, warehousing, offices, and associated retail and ancillary facilities.

Endangered species:

means a species that is listed or categorized<u>classified</u> as an "Endangered Species" on the Ontario-Ministry of Natural Resources' official Species at Risk<u>in Ontario</u> List, as updated and amended from time to time.

Erosion hazard: means the loss of land, due **to**

human or natural processes, that poses a threat to life and property. The *erosion hazard* limit is determined using considerations that include the 100 year erosion rate (the average annual rate of recession extended over a one hundred year time span), an allowance for slope stability, and an erosion/erosion access allowance.

Essential emergency service: means services which would be impaired during an emergency as a result of flooding, the failure of floodproofing measures and/or protection works, and/or erosion.

Fish: means fish, which as defined in the *Fisheries Act*, includes fish, shellfish, crustaceans, and marine animals, at all stages of their life cycles.
Fish habitat: as defined in the *Fisheries Act*, means spawning grounds and any other areas, including nursery, rearing, food supply, and migration areas on which *fish* depend directly or indirectly in order to carry out their life processes.

Flood fringe: for *river, stream and small inland lake systems,* means the outer portion of the *flood plain* between the *floodway* and the *flooding hazard* limit. Depths and velocities of flooding are generally less severe in the flood fringe than those experienced in the *floodway*.

Flood plain: for *river*, *stream and small inland lake systems*, means the area, usually low lands adjoining a watercourse, which has been or may be subject to *flooding hazards*.

Flooding hazard: means

the inundation, under the conditions specified below, of areas adjacent to a shoreline or a river or stream system and not ordinarily covered by water:

- a) along the shorelines of the Great Lakes - St. Lawrence River System and large inland lakes, the flooding hazard limit is based on the one hundred year flood level plus an allowance for wave uprush and other water-related hazards;
- b) along river, stream and small inland lake systems, the flooding hazard limit is the greater of:
 - the flood resulting from the rainfall actually experienced during a major storm such as the Hurricane Hazel storm (1954) or the Timmins storm (1961), transposed over a specific

watershed and combined with the local conditions, where evidence suggests that the storm

event could have potentially occurred over watersheds in the general area;

- 2. the one hundred year flood; and
- 3. a flood which is greater than 1. or 2. which was actually experienced in a particular watershed or portion thereof as a result of ice jams and which has been approved as the standard for that specific area by the Minister of Natural Resources;

except where the use of the *one hundred year flood* or the actually experienced event has been approved by the Minister of Natural Resources as the standard for a specific watershed (where the past history of flooding supports the lowering of the standard).

Floodproofing standard: means the combination of measures incorporated into the basic design and/or construction of buildings, structures, or properties to reduce or eliminate *flooding hazards*, *wave uprush* and *other water-related hazards* along the shorelines of the *Great Lakes - St. Lawrence River System* and *large inland lakes*, and *flooding hazards* along *river*, *stream and small inland lake systems*.

Floodway: for *river, stream and small inland lake systems,* means the portion of the *flood plain* where *development* and *site alteration* would cause a danger to public health and safety or property damage. Where the one zone concept is applied, the *floodway* is the entire contiguous *flood plain*.

Where the *two zone concept* is applied, the floodway is the contiguous inner portion of the *flood plain*,

representing that area required for the safe passage of flood flow and/or that area where flood depths and/or velocities are considered to be such that they pose a potential threat to life and/or property damage. Where the *two zone concept* applies, the outer portion of the *flood plain* is called the *flood fringe*.

Freight-supportive: in regard to land use patterns, means transportation systems and facilities that facilitate the movement of goods. This includes policies or programs intended to support efficient freight movement through the planning, design and operation of land use and transportation systems. Approaches may be recommended in guidelines developed by the Province or based on municipal approaches that achieve the same objectives.

Great Lakes - St. Lawrence River

System: means the major water system consisting of Lakes Superior, Huron, St. Clair,Erie and Ontario and their connecting channels, and the St.Lawrence River within the boundaries of the Province of Ontario.

Greenbelt Area: means the area identified in <u>Ontario</u> <u>Regulation</u> <u>59/05</u>, <u>as amende</u>d <u>from time</u> to time. **Green infrastructure:** means natural and humanmade elements that provide ecological and hydrological functions and processes. *Green infrastructure* can include components such as natural heritage features and systems, parklands, stormwater management systems, street trees, urban forests, natural channels, permeable surfaces, and green roofs.

Ground water feature: means water- related features in the earth's subsurface, including recharge/discharge areas, water tables, aquifers and unsaturated zones that can be defined by surface and subsurface hydrogeologic investigations.

Habitat of endangered species and threatened species: means<u>} habitat within the meaning of</u> Section 2 of the Endangered Species Act, 2007

- with respect to a species listed on the Species at Risk in Ontario List as an endangered or threatened species for which a regulation made underclause 55(1)(a is in force, the area prescribed by that regulation as the habitat of the species; or
- b) with respect to any other specieslisted on the Species at Risk in-Ontario List as an endangered orthreatened species, an area onwhich the species depends, directlyor indirectly, to carry on its lifeprocesses, including life processessuch as reproduction, rearing, hibernation, migration or feeding, asapproved by the Ontario Ministry of-Natural Resources; and

places in the areas described in clause (a) or (b), whichever is applicable, that are used by members of the species as dens, nests, hibernacula or other residences.

Hazardous forest types for wildland fire: means forest types assessed as being associated with the

risk of high to extreme wildland fire using risk assessment tools established by the Ontario Ministry of Natural Resources, as amended from time to time. Hazardous lands: means property or lands that could be unsafe for development due to naturally occurring processes. Along the shorelines of the *Great* Lakes - St. Lawrence River System, this means the land, including that covered by water, between the international boundary, where applicable, and the furthest landward limit of the *flooding* hazard, erosion hazard or dynamic *beach hazard* limits. Along the shorelines of large inland lakes, this means the land, including that covered by water, between a defined offshore distance or depth and the furthest landward limit of the flooding hazard, erosion hazard or dynamic beach hazard limits. Along river, stream and small *inland lake systems*, this means the land, including that covered by water, to the furthest landward limit of the *flooding hazard* or erosion hazard limits. Hazardous sites: means property or lands that could be unsafe for

or lands that could be unsafe for *development* and *site alteration* due to naturally occurringhazards. These may include unstable soils (sensitive marine clays [leda], organic soils) or unstable bedrock (karst topography). Hazardous substances: means substances which, individually, or in combination with other substances, are normally considered to pose a danger to public health, safety and the environment. These substances generally include a wide array of materials that are toxic, ignitable, corrosive, reactive, radioactive or pathological.

Heritage attributes: means the principal features or elements that contribute to a *protected heritage property*'s cultural heritage value or interest, and that must be retained. Attributes may include the property's built<u>, constructed</u>, or manufactured elements, as well as natural landforms, vegetation, water features, and its visual setting (includinge.g. significant views or vistas to or from a *protected heritage property*)

High quality: means primary and secondary sand and gravel resources and bedrock resources as defined in the Aggregate Resource Inventory Papers (ARIP).

Housing options: means a range of housing types such as, but not limited to single-detached, semidetached, rowhouses, townhouses, stacked townhouses, multiplexes, additional residential units, tiny homes, multi- residential buildings and uses such as, but not limited to life lease housing, coownership housing, co-operative housing, community land trusts, *affordable* housing, housing for people with *special needs*, and housing related to employment, institutional or educational uses.

Hydrologic function: means the functions of the hydrological cycle that include the occurrence, circulation, distribution and chemical and physical properties of water on the surface of the land, in the soil and underlying rocks, and in the atmosphere,

and water's interaction with the environment including its relation to living things.

Impacts of a changing climate:

means the potential for present and future consequences and opportunities from changes in weather patterns at local and regional levels including extreme weather events and increased climate variability

Individual on-site sewage

services: means sewage systems, as defined in O. Reg. 332/12 under the *Building Code Act, 1992,* that are owned, operated and managed by the owner of the property upon which the system is located.

Individual on-site water

services: means individual, autonomous water supply systems that are owned, operated and managed by the owner of the property upon which the system is located.

Infrastructure: means

physicstructures (facilities and corridors) that form the foundation for development. *Infrastructure* includes: sewage and water systems, septage treatment systems, stormwater management systems, waste management systems, electricity generation facilities, electricity transmission and distribution systems, communications/ telecommunications, transit and transportation corridors and facilities, oil and gas pipelines and associated facilities.

Institutional use: for the purposes of policy 3.1.5, means land uses where there is a threat to the safe evacuation of vulnerable populations such as older persons, persons with disabilities, and those who are sick or young, during an emergency as a result of flooding, failure of floodproofing measures or protection works, or erosion

Intensification: means the development of a property, site or area at a higher density than currently exists through:

- a) *redevelopment*, including the reuse of *brownfield sites*;
- b) the development of vacant and/or underutilized lots within previously developed areas;
- c) infill development; and
- d) the expansion or conversion of existing buildings.

Large inland lakes: means those waterbodies having a surface area of equal to or greater than 100 square kilometres where there is not a measurable or predictable response to a single runoff event.

Legal or technical reasons: means severances for purposes such as easements, corrections of deeds, quit claims, and minor boundary adjustments, which do not result in the creation of a new lot.

Low and moderate income households: means

- a) in the case of ownership housing, households with incomes in the lowest
 60 percent of the income distribution for the *regional market area*; or
- b) in the case of rental housing,

households with incomes in the lowest 60 percent of the income distribution for renter households for the *regional market area*.

Major facilities: means facilities which may require separation from *sensitive land uses*, including but not limited to airports, <u>manufacturing uses</u>,

transportation infrastructure and corridors, *rail facilities, marine facilities,* sewage treatment facilities, *waste management systems,* oil and gas pipelines, industries, energy generation facilities and transmission systems, and resource extraction activities.

Major goods movement facilities and corridors: means

transportation facilities and corridors associated with the inter- and intra-provincial movement of goods. Examples include: inter- modal facilities. ports, *airports*, *rail facilities*, truck terminals, freight corridors, freight facilities, and haul routes and primary transportation corridors used for the movement of goods. Approaches that are freight*supportive* may be recommended in guidelines developed by the Province or based on municipal approaches that achieve the same objectives.

Marine facilities: means ferries, harbours, ports, ferry terminals, canals and associated uses, including designated lands for future *marine facilities*.

Mine hazard: means any feature of a mine as defined under the *Mining Act*, or any related disturbance of the ground that has not been rehabilitated.

Minerals: means metallic minerals and nonmetallic minerals as herein defined, but does not include *mineral aggregate resources* or *petroleum resources*.

Metallic minerals means those minerals from which metals (e.g. copper, nickel, gold) are derived. Non-metallic minerals means those minerals that are of value for intrinsic properties of the minerals themselves and not as a source of metal. They are generally synonymous with industrial minerals.(e.g. asbestos, graphite, kyanite, mica, nepheline syenite, salt, talc, and wollastonite).

Mineral aggregate operation: means

- a) lands under license or permit, other than for *wayside pits and quarries,* issued in accordance with the *Aggregate Resources Act*;
- b) for lands not designated under the *Aggregate Resources Act*, established pits and quarries that are not in contravention of municipal zoning by-laws and including adjacent land under agreement with or owned by the operator, to permit continuation of the operation; and
- c) associated facilities used in extraction, transport, beneficiation, processing or recycling of *mineral aggregate resources* and derived products such as asphalt and concrete, or the production of secondary

related products.

Mineral aggregate resources:

means gravel, sand, clay, earth, shale, stone, limestone, dolostone, sandstone, marble, granite, rock or other material prescribed under the *Aggregate Resources Act* suitable for construction, industrial, manufacturing and maintenance purposes but does not include metallic ores, asbestos, graphite, kyanite, mica, nepheline syenite, salt, talc, wollastonite, mine tailings or other material prescribed under the *Mining Act*.

Mineral aggregate resource conservation: means

a) the recovery and recycling of manufactured materials derived from mineral aggregates (e.g. glass, porcelain, brick, concrete, asphalt, slag, etc.), for re-use in construction, manufacturing, industrial or maintenance projects as a substitute for new mineral aggregates; and

b) the wise use of mineral aggregates including utilization or extraction of on-site *mineral aggregate resources* prior to

development occurring.

Mineral deposits: means areas of identified *minerals* that have sufficient quantity and quality based on specific geological evidence to warrant present or future extraction.

Mineral mining operation: means mining operations and associated facilities, or, past producing mines with remaining mineral development potential that have not been permanently rehabilitated to another use

Minimum distance separation formulae: means formulae and guidelines developed by the Province, as amended from time to time, to separate uses so as to reduce incompatibility concerns about odour from livestock facilities.

Multimodal transportation system: means a transportation system which may **include** several forms of transportation such as automobiles, walking, trucks, cycling, buses, rapid transit, rail (such as commuter and freight), air and marine.

Municipal sewage services: means a sewage works within the meaning of section 1 of the *Ontario Water Resources Act* that is owned or operated by a municipality_including centralized and <u>decentralized systems</u>.

Municipal water services: means a municipal drinking-water system within the **meaning** of section 2 of the *Safe Drinking Water Act, 2002*, including centralized and decentralized systems.

Natural heritage features and areas: means features and areas, including *significant wetlands*, *significant coastal* wetlands, other *coastal wetlands* in Ecoregions 5E, 6E and 7E, *fish habitat, significant woodlands* and *significant valleylands* in Ecoregions 6E and 7E (excluding islands in Lake Huron and the

St. Marys River), habitat of endangered species and threatened species, significant wildlife habitat, and significant areas of natural and scientific interest, which are important for their environmental and social values as a legacy of the natural landscapes of an area.

Natural heritage system: means

a system made up of *natural heritage features and areas,* and linkages intended to provide connectivity (at the regional or site level) and support natural processes which are necessary to maintain biological and geological diversity, natural functions, viable populations of indigenous species, and ecosystems. These systems can include *natural heritage* features and areas, federal and provincial parks and conservation reserves, other natural heritage features, lands that have been restored or have the potential to be restored to a natural state, areas that support hydrologic functions, and working landscapes that enable ecological functions to continue. The Province has a recommended approach for identifying *natural heritage* systems, but municipal approaches that achieve or exceed the same objective may also be used.

Negative impacts: means

- a) in regard to policy 1.6.6.4 and 1.6.6.5,_ potential risks to human health and safety and degradation to the quality and quantity of water, sensitive surface water features and sensitive ground water features, and their related hydrologic functions, due to single, multiple or successive development. Negative impacts should be assessed through environmental studies including hydrogeological or water quality impact assessments, in accordance with provincial standards;
 - b) in regard to policy 2.2, degradation to the *quality and quantity of water, sensitive surface water features* and *sensitive ground water features*, and their related *hydrologic functions*, due to single, multiple or successive *development* or *site alteration* activities;
 - c) in regard to *fish habitat*, any permanent alteration to, or destruction of *fish habitat*, except where, in conjunction with the appropriate authorities, it has been authorized under the *Fisheries Act*; and
 - d) in regard to other *natural heritage features and areas*, degradation that threatens the health and integrity of the natural features or *ecological functions* for which an area is identified due to single, multiple or successive *development* or *site alteration* activities.

Normal farm practices: means a practice, as defined in the *Farming and Food Production Protection Act, 1998*, that is conducted in a manner consistent with proper and acceptable customs and standards as established and followed by similar agricultural operations under similar circumstances; or makes use of innovative

technology in a manner consistent with proper advanced farm management practices. Normal farm practices shall be consistent with the *Nutrient Management Act, 2002* and regulations made under that Act.

Oil, gas **and salt hazards:** means any feature of a well or work as defined under the *Oil, Gas and Salt Resources Act,* or any related disturbance of the ground that has not been rehabilitated.

On-farm diversified **uses:** means uses that are secondary to the principal agricultural use of the property, and are limited in area. *On-farm diversified uses* include, but are not limited to, home occupations, home industries, *agri- tourism uses*, and uses that produce value-added agricultural products. <u>Ground-mounted solar</u> facilities are permitted in *prime agricultural areas* and *specialty crop areas* only as *on-farm diversified uses*.

One hundred year flood: for

river, stream and small inland lake systems, means that flood, based on an analysis of precipitation, snow melt, or a combination thereof, having a return period of 100 years on average, or having a 1% chance of occurring or being exceeded in any given year.

One hundred year flood level: means

- a) for the shorelines of the Great Lakes, the peak instantaneous stillwater level, resulting from combinations of mean monthly lake levels and wind setups, which has a 1% chance of being equalled or exceeded in any given year;
- b) in the connecting channels (St. Marys, St. Clair, Detroit, Niagara andSt. Lawrence Rivers), the peak instantaneous stillwater level which has a 1% chance of being equalled or exceeded in any given year; andfor large inland lakes, lake levels and wind setups that have a 1% chance of being equalled or exceeded in any given year, except that, where sufficient water level records do not exist, the one hundred year flood level is based on the highest known water level and wind setups.

Partial services: means

- a) municipal sewage services or private communal sewage services and combined with individual on- site water services; or
- b) municipal water services or private communal water services-andcombined with individual on-site sewage services.

Petroleum resource operations: means

oil, gas and salt wells and associated facilities and other drilling operations, oil field fluid disposal wells and associated facilities, and wells and facilities for the underground storage of natural gas and other hydrocarbons.

Petroleum resources: means oil, gas, and salt (extracted by solution mining method) and formation water resources which have been identified through exploration and verified by preliminary drilling or other forms of investigation. This may include sites of former operations where resources are still present or former sites that may be converted to underground storage for natural gas or other hydrocarbons

Planned corridors: means corridors or future corridors which are required to meet projected needs, and are identified through provincial plans, preferred alignment(s) determined through the Environmental Assessment Act process, or identified through planning studies where the Ontario Ministry of Transportation. <u>Metrolinx, Ontario Ministry of</u> Energy, Northern Development and Mines or Independent Electricity System Operator (IESO) or any successor to those ministries or entities is actively pursuing the identification of a corridor. Approaches for the protection of planned corridors may be recommended in guidelines developed by the Province.

Portable asphalt plant: means a facility

- a) with equipment designed to heat and dry aggregate and to mix aggregate with bituminous asphalt to produce asphalt paving material, and includes stockpiling and storage of bulk materials used in the process; and
- b) which is not of permanent construction, but which is to be dismantled at the completion of the construction project.

Portable concrete plant: means a building or structure

- a) with equipment designed to mix cementing materials, aggregate, water and admixtures to produce concrete, and includes stockpiling and storage of bulk materials used in the process; and
- b) which is not of permanent construction, but which is designed to be dismantled at the completion of the construction project.

Prime agricultural area: means areas where *prime agricultural lands* predominate. This includes areas of *prime agricultural lands* and associated Canada Land Inventory Class 4 through 7 lands, and additional areas where there is a local concentration of farms which exhibit characteristics of ongoing agriculture. *Prime agricultural areas* may be identified by the Ontario Ministry of Agriculture and Food using guidelines developed by the Province as amended from time to time. A *prime agricultural area* may also be identified through an alternative agricultural land evaluation system approved by the Province.

Prime agricultural land: means *specialty crop areas* and/or Canada Land Inventory Class 1, 2, and 3 lands, as amended from time to time, in this order of priority for protection.

Private communal sewage services: means a

sewage works within the meaning of section 1 of the *Ontario Water Resources Act* that serves six or more lots or private residences and is not owned by a municipality.

Private communal water services:

means a non-municipal drinkingwater system within the meaning of section 2 of the *Safe Drinking Water Act, 2002* that serves six or more lots or private residences.

Protected heritage property:

means property designated under Parts IV, V or VI of the *Ontario Heritage Act*; property subject to a heritage conservation easement under Parts II or IV of the *Ontario Heritage Act*; property identified by the Province and prescribed public bodies as provincial heritage property under the Standards and Guidelines for Conservation of Provincial Heritage Properties; property protected under federal legislation, and UNESCO World Heritage Sites.

Protection works standards:

means the combination of nonstructural or structural works and allowances for slope stability and flooding/erosion to reduce the damage caused by *flooding hazards, erosion hazards* and *other waterrelated hazards,* and to allow access for their maintenance and repair.

Provincial and federal requirements:

means

- a) in regard to policy 1.6.11.2, legislation, regulations, policies and standardsadministered by the federal orprovincial governments for thepurpose of protecting the environmentfrom potential impacts associated withenergy systems and ensuring that thenecessary approvals are obtained;
- a) in regard to policy 2.1.6, legislation and policies administered by the federal orprovincial governments for the purpose of fisheries protection (including *fish* and *fish habitat*), and related, scientificallyestablished standards such as water quality criteria for protecting lake trout populations; and
- b) in regard to policy 2.1.7, legislation and policies administered by the provincial government or federal government, where applicable, for the purpose of protecting species at risk and their habitat.

Provincial plan: means a provincial plan **within** the meaning of section 1 of the *Planning Act*.

Public service facilities: means land, buildings and structures for the **provision** of programs and services provided or **subsidized** by a government or other body, such as social assistance, recreation, police and fire protection, health and educational programs, <u>long- term care services</u>, and cultural services. *Public service facilities* do not include *infrastructure*.

Quality and quantity of water: is measured by indicators associated with hydrologic function such as minimum base flow, depth to water table, aquifer pressure, oxygen levels, suspended solids, temperature, bacteria, nutrients and hazardous

contaminants, and hydrologic regime.

Rail facilities: means rail corridors, rail sidings, train stations, inter-modal facilities, rail yards and associated uses, including designated lands for future *rail facilities*.

Recreation: means leisure time activity undertaken in built or natural settings for purposes of physical activity, health benefits, sport participation and skill development, personal enjoyment, positive social interaction and the achievement of human potential.

Redevelopment: means the creation of new units, uses or lots on **previously** developed land in existing communities, including *brownfield sites*.

Regional market area: refers to an area that has a high degree of social and economic interaction. The upper or single-tier municipality, or planning area, will normally serve as the regional market area. However, where a regional market area extends significantly beyond these boundaries, then the regional market area may be based on the larger market area. Where regional market areas are very large and sparsely populated, a smaller area, if defined in an official plan, may be utilized.

Renewable energy source: means an energy source that is renewed by natural processes and includes wind, water, biomass, biogas, biofuel, solar energy, geothermal energy and tidal forces.

Renewable energy system: means a system that generates electricity, heat and/or cooling from a *renewable energy source.*

Reserve sewage system capacity: means design or planned capacity in a centralized waste water treatment facility which is not yet committed to existing or approved development. For the purposes of policy 1.6.6.6, reserve capacity for *private communal sewage services* and *individual on-site sewage services* is considered sufficient if the hauled sewage from the development can be treated and land-applied on agricultural land under the *Nutrient Management Act*, or disposed of at sites **approved** under the *Environmental Protection Act* or the *Ontario Water Resources Act*, but not by land-applying untreated, hauled sewage.

Reserve water system capacity: means design or planned capacity in a centralized water treatment facility which is not yet committed to existing or approved development.

Residence surplus to a farming operation: means an existing habitable farm residence that is rendered surplus as a result of **farm** consolidation (the acquisition of additional farm parcels to be operated as one farm operation).

Residential intensification: means intensification of a property, site or area which results in a net increase in residential units or accommodation and includes: ;

a) redevelopment, including the redevelopment

of brownfield sites;

- b) the development of vacant or underutilized lots within previously developed areas;
- c) infill development:
- d) <u>development and</u> <u>introduction of new *housing*</u> <u>options within previously</u> <u>developed areas;</u>
- e) the conversion or expansion of existing industrial, commercial and institutional buildings for residential use; and
- f) the conversion or expansion of existing residential buildings to create new residential units or accommodation, including accessory apartments, <u>secondadditional residential</u> units and, rooming houses, and other housing options.

River, stream and small inland

lake systems: means all watercourses, rivers, streams, and small inland lakes or waterbodies that have a measurable or predictable response to a single runoff event.

Rural areas: means a system of lands within municipalities that may include rural *settlement areas, rural lands, prime agricultural areas,* natural heritage features and areas, and resource areas.

Rural lands: means lands which are

located outside *settlement areas* and which are outside *prime agricultural areas*.

Sensitive: in regard to *surface water features* and *ground water features*, means areas that ar;particularly susceptible to impacts from activities orevents including, but not limited to, water withdrawals, and additions of pollutants. Sensitive land uses: means buildings, amenity areas, or outdoor spaces where routine or normal activities occurring at reasonably expected times would experience one or more *adverse effects* from contaminant discharges generated by a nearby *major facility. Sensitive land uses* may be a part of the natural or built environment. Examples may include, but are not limited to: residences, day care centres, and educational and health facilities.

Settlement areas: means urban areas and rural settlement areas within municipalities (such as cities, towns, villages and hamlets) that are:

- a) built up areas where development is concentrated and which have a mix of land uses; and
- b) lands which have been designated in an official plan for development over the long- term planning horizon provided for in policy 1.1.2. In cases where land in *designated growth areas* is not available, the *settlement area* may be no larger than the area where development is concentrated.

Sewage and water services: includes *municipal* sewage services and *municipal water services*, private communal sewage services and private communal water services, individual on-site sewage services and individual on-site water services, and partial services.

Significant: means

- a) in regard to *wetlands*, *coastal wetlands* and *areas of natural and scientific interest*, an area identified as provincially significant by the Ontario Ministry of Natural Resources using evaluation procedures established by the Province, as amended from time to time;
- b) in regard to *woodlands*, an area which is ecologically important in terms of features such as species composition, age of trees and stand history; functionally important due to its contribution to the broader landscape because of its location, size or due to the amount of forest cover in the planning area; or economically important due to site quality, species composition, or past management history. These are to be identified using criteria established by the Ontario Ministry of Natural Resources:
- c) in regard to other features and areas in policy 2.1, ecologically important in terms of features, functions, representation or amount, and contributing to the quality

and diversity of an identifiable geographic area or *natural heritage system*;

- d) in regard to *mineral* potential, an area identified as provincially significant through evaluation procedures developed by the Province, as amended from time to time, such as the Provincially Significant Mineral Potential Index; and
- e) in regard to cultural heritage and archaeology, resources that have been determined to have cultural heritage value or interest. <u>Processes for determining</u> <u>cultural heritage value or interest are</u> <u>established by the Province under the</u> <u>authority of the Ontario Heritage Act.</u> <u>National and international criteria are</u> <u>established by the certifying bodies for the</u> <u>important contribution they make to our</u> <u>understanding of the history of a place, an-</u> <u>event, or a people</u>

Criteria for determining significance for the resources identified in sections (c) (\underline{d}) -(e) are recommended by the Province, but municipal approaches that achieve or exceed the same objective may also be used.

While some significant resources may already be identified and inventoried by official sources, the significance of others can only be determined after evaluation.

Site alteration: means activities, such as grading, excavation and the placement of fill that would change the landform and natural vegetative characteristics of a site.

For the purposes of policy 2.1.4(a), *site alteration* does not include underground or surface mining of *minerals* or advanced exploration on mining lands in *significant areas of mineral potential* in Ecoregion 5E,

where advanced exploration has the same meaning as in the *Mining Act*. Instead, those matters shall be subject to policy 2.1.5(a).

Special needs: means any housing, including dedicated facilities, in whole or in part, that is used by people who have specific needs beyond economic needs, including but not limited to, needs such as mobility requirements or support functions required for daily living. Examples of *special needs* housing may include, but are not limited to, long- term care homes, adaptable and accessible housing, and housing for persons with disabilities such as physical, sensory or mental health disabilities, and housing for older persons.

Special Policy Area: means an area within a community that has historically existed in the *flood plain* and where site-specific policies, approved by both the Ministers of Natural Resources and Municipal Affairs and Housing, are intended to provide for the continued viability of existing uses (which are generally on a small scale) and address the significant social and economic hardships to the community that would result from strict adherence to provincial policies concerning development. The criteria and procedures for approval are established by the Province.

A *Special Policy Area* is not intended to allow for new or intensified *development* and *site alteration*, if a community has feasible opportunities for *development* outside the *flood plain*.

Specialty crop area: means areas designated using guidelines developed by the Province, as amended from time to time. In these areas, specialty crops are predominantly grown such as tender fruits (peaches, cherries, plums),grapes, other fruit crops, vegetable crops, greenhouse crops, and crops from agriculturally developed organic soil, usually resulting from:

- a) soils that have suitability to produce specialty crops, or lands that are subject to special climatic conditions, or a combination of both;
 - b) farmers skilled in the production of specialty crops; and
 - c) a long-term investment of capital in areas such as crops, drainage, infrastructure and related facilities and services to produce, store, or process specialty crops.

Surface water feature: means water- related features on the earth's surface, including headwaters, rivers, stream channels, inland lakes, seepage areas, recharge/discharge areas, springs, wetlands, and associated riparian lands that can be defined by their soil moisture, soil type, vegetation or topographic characteristics.

Threatened species: means a species that is listed or categorized as a "Threatened Species" on the Ontario Ministry of Natural Resources' official Species at Risk<u>in Ontario</u> List, as updated and amended from time to time.

Transit-supportive: in regard to land use patterns,

means development that makes transit viable, optimizes investments in transit infrastructure, and improves the quality of the experience of using transit. It often refers to compact, mixed-use development that has a high level of employment and residential densities, including air rights development, in proximity to transit stations, corridors and associated elements within the *transportation system.* Approaches may be recommended in guidelines developed by the Province or based on municipal approaches that achieve the same objectives.

Transportation demand management: means a set of strategies that result in more efficient use of the *transportation system* by influencing travel behaviour by mode, time of day, frequency, trip length, regulation, route, or cost.

Transportation system: means a system consisting of facilities, corridors and rights-of-way for the movement of people and goods, and associated transportation facilities including transit stops and stations, sidewalks, cycle lanes, bus lanes, high occupancy vehicle lanes, *rail facilities*, parking facilities, park'n'ride lots, service centres, rest stops, vehicle inspection stations, inter-modal facilities, harbours, *airports, marine facilities*, ferries, canals and associated facilities such as storage and maintenance.

Two zone concept: means an approach to *flood plain* management where the *flood plain* is differentiated in two parts: the *floodway* and the *flood fringe*.

Valleylands: means a natural area that occurs in a valley or other landform depression that has water flowing through or standing for some period of the year.

Vulnerable: means surface and/or ground water that can be easily changed or impacted.

Waste management system: means sites and facilities to accommodate solid waste from one or more municipalities and includes recycling facilities, transfer stations, processing sites and disposal sites.

Watershed: means an area that is drained by a river and its tributaries.

Wave uprush: means the rush of water up onto a shoreline or structure following the breaking of a wave; the limit of wave uprush is the point of furthest landward rush of water onto the shoreline.

Wayside pits and quarries: means a temporary pit or quarry opened and used by or for a public authority solely for the purpose of a particular project or contract of road construction and not located on the road right-of-way.

Wetlands: means lands that are seasonally or permanently covered by shallow water, as well as lands where the water table is close to or at the surface. In either case the presence of abundant water has caused the formation of hydric soils and has favoured the dominance of either hydrophytic plants or water tolerant plants. The four major types of

wetlands are swamps, marshes, bogs and fens. Periodically soaked or wet lands being used for agricultural purposes which no longer exhibit wetland characteristics are not considered to be wetlands for the purposes of this definition.

Wildland fire assessment and mitigation standards: means the combination of risk assessment tools and environmentally appropriate mitigation measures identified by the Ontario Ministry of Natural Resources to be incorporated into the design, construction and/or modification of buildings, structures, properties and/or communities to reduce the risk to public safety, infrastructure and property from wildland fire.

Wildlife habitat: means areas where plants, animals and other organisms live, and find adequate amounts of food, water, shelter and space needed to sustain their populations. Specific wildlife habitats of concern may include areas where species concentrate at a vulnerable point in their annual or life cycle; and areas which are important to migratory or nonmigratory species.

Woodlands: means treed areas that provide environmental and economic benefits to both the private landowner and the general public, such as erosion prevention, hydrological and nutrient cycling, provision of clean air and the longterm storage of carbon, provision of wildlife habitat, outdoor recreational opportunities, and the sustainable harvest of a wide range of woodland products. *Woodlands* include treed areas, woodlots or forested areas and vary in their level of significance at the local, regional and provincial levels .*Woodlands* may be delineated according to the *Forestry Act* definition or the Province's Ecological Land Classification system definition for "forest



COUNCIL RESOLUTION August 27, 2019

77 Little Bridge Street

Resolution No. 459-19 Moved by Mayor Lowry Seconded by Councillor Dalgity THAT_Council approve the installation of vinyl arch windows at 77 Little Bridge Street as presented to the Heritage Committee.

CARRIED

I, Jeanne Harfield, Deputy Clerk for the Corporation of the Municipality of Mississippi Mills, do hereby certify that the above is a true copy of a resolution enacted by Council.

anne Harfield Deputy Clerk





COUNCIL RESOLUTION August 27, 2019

R. Tait McKenzie plaque at Almonte Old Town Hall

Resolution No. 460-19 Moved by Councillor Maydan Seconded by Councillor Guerard THAT Council approve that the new R. Tait McKenzie plaque be mounted on the Old Town Hall at the base of the tower, on the façade of the building closest to the cenotaph.

CARRIED

I, Jeanne Harfield, Deputy Clerk for the Corporation of the Municipality of Mississippi Mills, do hereby certify that the above is a true copy of a resolution enacted by Council.

nne Harfield Deputy Clerk

